

IHNC Community Opportunities Plan of Action Phase 1 and Phase 2 Report



Table of Contents

Executive Summary	4
Phase 1 Engagements	6
Listening Session Structure	
Overall Themes	7
Phase 2 Engagements	9
Engagement Structure	
Phase 2 Overall Themes	
Potential Community Opportunity Plan of Action Measures	
Noise	14
Transportation	14
Quality-of-Life Improvements	22
Economic Opportunities	
Cultural Resources	

List of Appendices

Appendix A: Phase 1 Invite and Attendee Lists Appendix B: Phase 1 Listening Session Materials Appendix C: Phase 1 Feedback Appendix D: Phase 2 Materials Appendix E: Phase 2 Feedback





Table of Figures

Figure 1. IHNC Project and Study Area	4
Figure 2. Listening Section Structure	6
Figure 3. Sign in at August 2023 Listening Session	7
Figure 4. Phase 1 Listening Session Set Up	<mark>8</mark>
Figure 5. Phase 2 Open House Summary	9
Figure 6. Stallings St. Claude Recreation Center, December 14, 2023	10
Figure 7. Villa St. Maurice Christopher Homes, December 13, 2023	10
Figure 8. Gather Virtual Room	11
Figure 9: Photo from December 11, 2023 Meeting	





Executive Summary

Congress is investing in the U.S. Army Corps of Engineers' (USACE's) modernization of the Inner Harbor Navigation Canal (IHNC) lock. A unique aspect of the project is the IHNC Community Opportunities Plan of Action (COPA), which allows USACE to implement a robust suite of improvements to address impacts in Bywater, Holy Cross, the Lower Ninth Ward, and St. Claude. Along with actions to minimize construction impacts, funds will be available to invest in the community to build new features or

implement programs to address new and longstanding community needs and bolster quality of life.

USACE, along with its consultant team, conducted a two-phased approach to stakeholder and environmental justice engagement as part of its effort to develop and refine a comprehensive, communitycentered COPA for the surrounding IHNC neighborhoods. Phase 1, which occurred between July The IHNC Community Opportunity Plan of Action (COPA) is a public-facing term that is being used to address the mitigation measures that will be developed for the Community Impacts Mitigation Plan (CIMP). COPA is a more understandable term than CIMP.

and August 2023, focused on receiving feedback from community stewards on previously proposed mitigation measures from the 1995 Community Impacts Mitigation Plan (CIMP) and 1997 New Lock and



Figure 1. IHNC Project and Study Area

Connecting Channels Evaluation Report, particularly understanding indirect mitigation measures and community needs. Phase 1 allowed the team to understand the community's vision early in the engagement process. Feedback received during Phase 1 was documented in an initial Phase 1 report. Phase 2 engagements, which occurred in December 2023, built on the feedback collected from the four communities to help refine and add to the previously proposed COPA measures. Additionally, Phase 2 engagements provided greater detail on anticipated direct impacts and community opportunities to help address those impacts. This report builds on the Phase 1 report. It describes the Phase 1 and 2 engagement processes and summarizes the ideas heard in Potential Community Opportunity Plan of Action Measures. The appendices document the materials used for the engagements, the participants who engaged, and the raw feedback received.

This two-phased engagement process successfully engaged over 280 people, which resulted in more than 500 formal comments, informal comments, and mapped input points. The project team aggregated this input, resulting in approximately 90 potential COPA measures. The potential COPA measures are categorized by topic: noise, transportation, quality of life, economic, and cultural resources. All ideas are documented in Potential Community Opportunity Plan of Action Measures.





During Phase 1, more than 20 community stewards representing the four neighborhoods provided input on their needs and vision for their communities. Major themes from the conversations included concerns regarding transparency and lack of trust in USACE, the need to understand more project details, the desire to be self-sustaining communities, and concerns regarding climate change and flooding impacts. Participants also suggested several COPA measure ideas, including ideas for a splash pad, job training, business assistance, green infrastructure, affordable housing, a police substation, and a health clinic. **Phase 1 Engagements** provides additional details on Phase 1.

Phase 2 engagements were designed to continue the conversation by demonstrating what USACE heard from the four communities during Phase 1 and how USACE took that feedback to revise and augment the previously proposed COPA measures. USACE solicited additional public feedback on the proposed COPA measures to understand if the project team heard the communities' concerns correctly and if there were any additional community opportunities that should be considered. Understanding the communities' desires for increased transparency and an understanding of the lock replacement itself, materials were developed to explain the purpose, potential phasing, and potential impacts of the proposed lock replacement. At the meetings, the project team also answered overarching questions related to the project and its potential impacts to the four neighborhoods one-on-one with residents. Materials were designed to address misunderstandings and concerns brought up during Phase 1, such as providing a preliminary construction schedule and engaging participants in feedback activities on COPA measures. More than 400 community ideas were documented and then aggregated. Major themes were similar to Phase 1 and included the need for transparency; improved transit, bike, and pedestrian facilities; improved parks and greenspace; affordable housing; and green infrastructure, as well as concerns with flooding and climate change and the desire for business assistance. Phase 2 Engagements provides more information on Phase 2.





Phase 1 Engagements

As part of Phase 1, listening sessions were held at the Ellis Marsalis Center on August 9, 2023, from 10:30 a.m. to 12 p.m. and August 10, 2023, from 5:30 to 7:00 p.m. The listening sessions provided an initial opportunity to introduce the COPA and receive feedback on the community's vision for the future of their neighborhoods to better identify relevant COPA measures. Eighty invitations were sent to neighborhood association leadership, nonprofits, and clergy who represented Bywater, Holy Cross, the Lower Ninth Ward, and St. Claude. Participants for the two sessions totaled 22, which included representatives from each of the four IHNC neighborhoods.

Listening Session Structure

The listening sessions began with an introduction to the IHNC lock replacement project and the COPA initiative. The new, three-minute <u>video</u> was played to provide background on the IHNC, the need for modernization, and the call for COPA. Then, attendees participated in facilitated, interactive activities that included community visioning and COPA improvements prioritization. They were encouraged to review the information on display boards and ask questions. Facilitated small group discussions were held to gather details about the vision and priorities for improvements within the neighborhoods. Participants were given hard copies of the boards displayed as well as the web address and QR code for the Gather virtual room, which houses all Phase 1 materials virtually. Additionally, participants were invited to add subsequent comments to the Gather virtual room and encouraged to share the website with others who would have interest in and ideas for the IHNC lock replacement and COPA.



Figure 2. Listening Session Structure

In addition to the listening sessions, the project team participated in the Lower 9 Festival on Saturday, August 26, 2023. Team members staffed a table at the festival from 10:00 a.m. to 1:00 p.m. Materials included the COPA board, business cards, QR codes leading to the Gather virtual room, an iPad with the Gather virtual room, frequently asked questions handouts, comment sheets, and a sign-up sheet for those interested in receiving updates. The team also provided snacks including water, cookies, and fruit snacks.





The team spoke with 30 people at the festival, and 11 of which signed up to receive updates. During the event, Colonel Jones stopped by the table and spoke with residents on an individual basis when they had questions. Many people took business cards with the Gather virtual room QR code to review and provide comments later. There were 22 distinct views of the Gather virtual room on August 26, with most interest being shown in the video and the background information station. Of those who engaged in person, many were unaware of the project, so the team provided a short project description and then focused on the COPA. A few people



had knowledge of earlier concepts. Most people Figure 3. Sign-In Table at August 2023 Listening Session

were excited or pleased about the possibility of investing in the communities.

Overall Themes

While the focus during Phase 1 was to better understand the relevance of previous mitigation measures and identify new ones, many comments from participants centered around a handful of overall themes or expectations—not necessarily tied to specific COPA measures. These overarching themes included the need for transparency and the current lack of trust within the community, the need for self-sustaining communities, and the need to understand project details (e.g., timeline, budget, footprint, and impacts).

To instill greater trust and increase transparency, several (if not most) participants called for a more regular cadence of communication across traditional communication channels, such as email, texts, and calls. They did not seem particular about the channel but more about the frequency to understand what is going on with the lock replacement project. Community stewards also emphasized that the investments and improvements should be community-driven, and rather than a one-time investment, funding should be continual.

There is a desire for self-sustaining communities. Economic development opportunities are important for each community; however, there were multiple concerns about gentrification. Balancing the need to maintain affordability in the neighborhoods while making improvements will be key. The community is proud of the progress made to date. They are concerned the project will erode or erase those successes and progress made thus far. Community stewards want to see walkability and support for small businesses. Participants also emphasized the need for Americans with Disabilities Act (ADA)–accessible transportation options within the community and on the new bridge. Easy access across the canal is important to integrate the Lower Ninth Ward into the Greater New Orleans area. They want the bridge to be built to serve all persons in the community, including those without cars and/or with disabilities. Safe, easy-to-use, and ADA-accessible transportation options are desired.





Culture is essential. The community does not want historic monuments and plaques, but they want cultural investment that is long term and based on the community. It is important to community stewards that USACE acknowledges the history/those who risked their lives to build the IHNC lock and community. However, there was concern that people and businesses need their basic needs met first, such as housing and food, before they can focus on other types of community improvements.

There were questions and misconceptions about the overall lock replacement project. The community was concerned about transportation and use of the bridge before, during, and after construction. They were particularly concerned with how the bridge shutdown would impact businesses during construction, and what happens with the bridges during an evacuation. It seems there was a misconception that the bridge would be shut down completely for extended periods of time, if not for the full duration of the whole project. Additional concerns included the timeline and budget for the project and improvements.

Additional commentary and misconceptions noted include: the St. Claude Bridge would be closed the whole time during construction, the lock is being significantly widened, USACE would use dynamite to remove the existing infrastructure, there will be increased flooding during and after construction, and the project would provide no direct benefits to the neighborhoods. The project team will acknowledge these misconceptions to better inform the materials developed and conversations had during future engagements.

It is important for the project team to keep these overall community concerns and overarching themes in mind when considering COPA measures. There may be an opportunity for USACE to take the spirit of these concerns and develop them into potential community opportunities.



Figure 4. Phase 1 Listening Session Setup





Phase 2 Engagements

During Phase 1, the project team received input from community stewards on potential community opportunities to be included in the COPA. Phase 2 engagements were designed to close the feedback loop with those who were invited to participate in Phase 1, soliciting additional feedback from those community stewards but also from the general public, particularly residents from within the four communities who potentially would be impacted by the IHNC lock replacement. This phase of engagements focused on increasing transparency into the overall lock replacement by providing educational information on the proposed lock replacement, the anticipated construction phasing of the lock replacement, and the potential impacts to the communities.

While Phase 1 included a more targeted approach for

Phase 2 Goals:

- Solicit additional input and feedback on potential COPA measures.
- Clarify if the project team heard the community's vision, concerns, and ideas correctly during Phase 1.
- Educate the public on the lock replacement, the potential impacts of the lock replacement, and COPA.

receiving community feedback, Phase 2 engagements took the conversation to a broader audience anyone and everyone within the four potentially impacted neighborhoods. A total of 237 people attended the four meetings, providing more than 400 interactive or mapped comments and 77 written comment forms. There were an additional 114 clicks into the Gather virtual room.

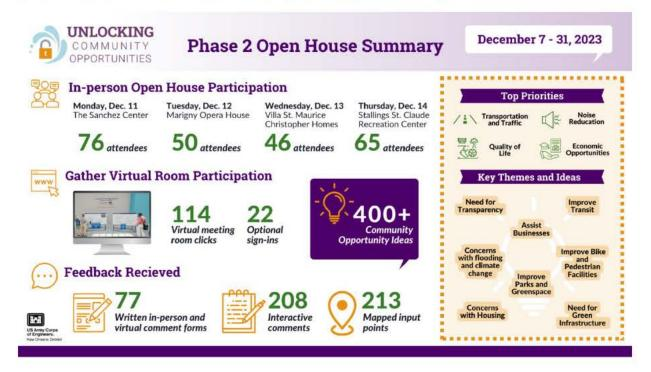


Figure 5. Phase 2 Open House Summary





Engagement Structure

In-Person Engagement

The project team hosted a series of four inperson, open-house public meetings at community centers within the potentially impacted neighborhoods—Bywater, Holy Cross, the Lower Ninth Ward, and St. Claude. Special consideration was given to the times and locations of the engagements to increase access and availability.



Figure 6. Stallings St. Claude Recreation Center, December 14, 2023

Monday, December 11, 2023 5:30 – 7:30 p.m. The Sanchez Center 1616 Fats Domino Avenue, New Orleans *76 attendees*

Tuesday, December 12, 2023 5:30 – 7:30 p.m. Marigny Opera House 725 St. Ferdinand Street, New Orleans 50 attendees

Wednesday, December 13, 2023 5:30 – 7:30 p.m. Villa St. Maurice Christopher Homes 500 St. Maurice Avenue, New Orleans 46 attendees

Thursday, December 14, 2023 4:30 – 6:30 p.m.

Stallings St. Claude Recreation Center 4300 St. Claude Avenue, New Orleans 65 attendees



Figure 7. Villa St. Maurice Christopher Homes, December 13, 2023





At the open houses, stations equipped for facilitated one-on-one conversations were spread throughout the meeting space. The stations included content on the project background (basic facts about the lock replacement) along with anticipated community impacts and potential types of community opportunities. **Recognizing that no one size fits all when it comes to how people are comfortable providing feedback**, **each station included at least one if not multiple feedback mechanisms to better gather public input**. Additionally, participants were provided comment cards at the sign-in table along with a printed copy of each station's materials in addition to a map that contained the anticipated residential right-of-way needs and more information on how locks work. During the four in-person meetings, participants completed 55 written comment forms. Additionally, participants provided 208 interactive feedback comments from the in-person stations and mapped 213 input points at interactive maps.

Virtual Engagement

An online open house using CDM Smith's Gather platform accompanied the in-person meetings to increase access and transparency (<u>https://gather.cdmsmith.com/v/YbjN3GAnqA7</u>). From December 7 to December 31, 2023, the Gather virtual room had 114 clicks into the meeting room and 22 people chose to provide their name on the optional sign-in form. The materials displayed in the virtual room mimicked that provided in person. Participants provided 20 comment forms online and two emails between December 7 and December 31, 2023.



Figure 8. Gather Virtual Room





Phase 2 Overall Themes

While the goal of Phase 2 was to better understand the community opportunity ideas, many comments also centered around a handful of overall themes—not necessarily tied to specific COPA measures. These overarching themes were similar to those heard during Phase 1 and included the need for transparency, the current lack of trust within the community, and the need to understand project details (e.g., timeline, budget, footprint, and impacts).

Throughout the engagements, members of the community also expressed concerns with the project as a whole. Concerns centered around flooding and worsening the effect of climate change, destruction of the neighborhoods and property value, and pollution. Approximately 66% of comments received were unsupportive of the project. Many people suggested USACE should fill in the canal and close the lock. Although the project team heard opposition and concerns from participants during the open houses and through the various feedback mechanisms, often, after talking to project team members, members of the public would still offer feedback on community opportunities for USACE to consider as well. The Potential Community Opportunity Plan of Action Measures document these ideas.



Figure 9: Photo from December 11, 2023, Open House





Potential Community Opportunity Plan of Action Measures

As part of the lock replacement project, funds would be available to build new features or implement other measures to address community needs and bolster community resiliency and quality of life in the surrounding neighborhoods to help offset direct and indirect impacts caused by the lock replacement. The following community opportunities were suggested during the aforementioned Phase 1 listening sessions, the Phase 2 Open Houses, and the Gather Room from August through December 2023.

The following set of tables is a high-level analysis to help facilitate USACE's decision-making process by organizing disparate conversations and feedback and is not considered a legal interpretation of any legal code or statute.

- The impact addressed also includes the "spirit" of the suggestion if additional context was provided at time of receipt.
- The authorization referenced is the Water Resources Development Act of 1996, Section 844 of 1986 as amended directing implementation of a "Community Impact Mitigation Plan."
- Environmental justice indicators are derived from the Council on Environmental Quality's Climate and Economic Justice Screening Tool (CEJST) and the U.S. Environmental Protection Agency's (EPA's) EJScreen: Environmental Justice Screening and Mapping Tool. These environmental justice factors would be the factors that the proposed measure may improve, even if not directly related to the observed direct impact of the project. Because communities are complex ecosystems, it could be possible to link many measures to a majority of factors or indicators, so those listed below may not be exhaustive. In many cases, these tools overlap in their factors, which will be duplicated below. In some cases, there are differing indices or ways data are shown, so there may be differences. For that reason, both are listed and crossreferenced.
- Origin of idea maps the COPA measure to the 1995 CIMP and 1997 Evaluation Report and/or the engagements in Phase 1, and generally speaks to whether this was an idea that was brought up by a single person or multiple people. New Phase 2 Potential Measures include an origin from the in-person or virtual formal comments, the informal open house activities, or both.
- Phase 2 considerations include additional input received during the Phase 2 engagements. Additionally, any new COPA measures from Phase 2 are identified as New Phase 2 Potential Measures in the following blue and green tables.





I

		-		
	-	-	-	-
IN	O		5	е
	-		~	-

Potential Measure	Soundproofing
Definition	Soundproof residential and/or commercial structures within areas where high levels of noise are anticipated. Soundproofing could include installing insulation, soundwalls, or other noise reduction measures.
Impacts Addressed	Helps address noise levels during construction.
Ties to the Authorization	Addresses a direct impact, though not necessarily social or cultural; addresses an indirect social and cultural impact resulting from the effects of high noise levels such as impediments to conducting business, gathering, etc.
Environmental Justice Indicator Addressed	 EJScreen: Socioeconomic Indicators: Percent Low Income CEJST: Health: Asthma, Low Life Expectancy Workforce Development: High School Education
Potential Operational Considerations	Who would do the installation? Would USACE contract out directly to a vendor to install? Determination would need to be made about who would get an air conditioner vs. insulation, or both.
Origin of Idea	Idea of soundproofing homes and businesses, including the use of air conditioners as a tool, is found in the 1995 CIMP/1997 Evaluation Report. One community steward expressed interest in the idea during listening session 1, along with multiple comments about general concerns with noise during construction.
Phase 2 Considerations	Participants asked for USACE to address noise impacts from construction via soundproofing five times. Additional participants asked for more information on noise impacts and the noise study. One person suggested silent railroad crossings at Poland Avenue to help reduce noise in the area.

Transportation

Potential Measure	Easy Access Across the Canal	
Definition	Provide easy access across the canal to integrate the Lower Ninth Ward into the Greater New Orleans area. While this was a very broad recommendation, additional related ideas were provided during Phase 2 and categorized below.	
Impacts Addressed	This would help address lack of access to businesses, jobs, healthcare, and food, and increase access for police presence.	
Ties to the Authorization	Addresses an indirect social impact.	
Environmental Justice Indicator Addressed	EJScreen: Critical Service Gaps: Transportation Access, Food Desert Socioeconomic Indicators: Percent Low Income	





Potential Community Opportunity Plan of Action Page 15

	CEJST: • Transportation: Transportation Barriers, Traffic Proximity, and Volumes • Workforce Development: Unemployment
Potential Operational Considerations	What does better access mean to the communities? What modes of transportation would provide the easiest access across the canal?
Origin of Idea	Transportation accommodations to improve access were considered in the 1995 CIMP/ 1997 Evaluation Report. Residents expressed the need for better access across the canal during listening session 1.
Phase 2 Considerations	Improved access across the canal and between neighborhoods were noted comments. People want a new bridge with lights, additional lanes on the existing bridges, protected bike paths on the bridges, larger walkways on the bridges, and additional transit, including bus and streetcars, across the canal. Additional ideas included a ferry across the canal between Holy Cross and Bywater.
	Three comments stating the current bridge curfews should be enforced to help with ease of access were documented.
	The need for safe, reliable evacuation routes and emergency vehicles/EMS crossing the canal was also noted three times.

Potential Measure	Traffic Cameras at Lights
Definition	Install traffic cameras at lights to increase safety/surveillance at problematic intersections.
Impacts Addressed	Helps address lack of safety/stopping at intersections when people cross the bridge and promote behavior changes in drivers to increase safety in the neighborhoods.
Ties to the Authorization	Addresses an indirect social/cultural impact associated with being separated by the original canal construction (community cohesion) and isolation from police presence.
Environmental Justice Indicator Addressed	 EJScreen: Health Disparities: Low Life Expectancy CEJST: Transportation: Traffic Proximity and Volume Health: Low Life Expectancy
Potential Operational Considerations	What are the most critical intersections for cameras? Need to work with City of New Orleans or the state (owner of road and traffic system) to install/monitor cameras.





Origin of Idea	One community steward expressed this idea during listening session 1.
Phase 2 Considerations	 17 locations were identified on maps where participants would like to see traffic cameras. These included: St. Claude: N. Prieur St. and Poland Ave., N. Robertson St. and Desire St., N. Claiborne Ave. and Alvar St., St. Claude Ave. and Pauline St., St. Claude Ave. and Congress St., St. Claude Ave. and Franklin Ave. Bartholomew St. and N. Galvez St., N. Johnson St. and Desire St. Bywater: St. Claude Bridge, N. Prieur St. and Poland Ave., N. Robertson St. and Poland Ave., Poland Ave. and Dauphine St., Lesseps St. and Royal St., St. Claude Ave. and Franklin Ave. Lower Ninth Ward: St. Claude Ave. Bridge, N. Claiborne Bridge, N. Claiborne Ave. and Tennessee St., St. Claude Ave. and Fats Domino Ave., N. Villere St. and Reynes St. Holy Cross: St. Claude Ave. Bridge, St. Claude Ave. and Fats Domino Ave.

Potential Measure	Additional Public Transit
Definition	Coordinate with the Regional Transit Authority (RTA) to provide additional public transit to increase access in/out of the communities.
Impacts Addressed	Helps address lack of access to businesses, jobs, healthcare, and food.
Ties to the Authorization	Addresses an indirect social and culture impact to community cohesion and economic opportunity.
Environmental Justice Indicator Addressed	 EJScreen: Critical Service Gaps: Transportation Access Socioeconomic Indicators: Percent Low Income Pollution and Sources: Traffic Proximity, Diesel Particulate Matter Health Disparities: Asthma, Persons with Disabilities, Low Life Expectancy CEJST: Transportation: Diesel Particulate Matter Exposure, Transportation Barriers, Traffic Proximity and Volume Workforce Development: High School Education, Unemployment, Low Median Income, Poverty, Unemployment Health: Asthma, Diabetes, Heart Disease, Low Life Expectancy
Potential Operational Considerations	Which modes of public transit are desired in the community? Where is additional public transit needed? Is there need for an additional bus route or added service (increased service frequency, added stops, more accessible stops)?





Origin of Idea	Public transit was not considered in the 1995 CIMP / 1997 Evaluation Report. Residents expressed the need for better access across the canal during listening session 1, and increased public transit was one suggestion.
	19 indicators for bus improvements were documented, including adding bus stops, covered bus stops, and expanding service improvements. One participant suggested to engage Ride New Orleans as a partner.
	Specified locations for bus stops included:
	 St. Claude: Pauline St. and N. Galvez St., Desire St. and N. Galvez St. Bywater: Along Chartres St. and Royal St.
Phase 2	 Lower Ninth Ward: St. Claude Ave. and Angela St., Jourdan Ave and Marais St., Alabo St. and Marais St., St. Claude Ave. and Lizardi St., St Calude Ave. and Delery St.
Considerations	Holy Cross: Fast Domino Ave. and Dauphine St., St. Claude Ave. and Lizardi St., St. Calude Ave. and Delery St.
	Specified locations for increased bus service included:
	Bywater: Royal St., Chartres St.
	Lower Ninth Ward: St. Claude Ave.
	Holy Cross: St. Calude Ave.
	Additionally, the St. Claude. Ave. streetcar restoration over the bridge was
	noted as an idea four times. One comment noted the desire for rapid transit.

Potential Measure	ADA-Compliant Transportation		
Definition	Provide ADA-accessible transportation options that are safe and reliable to increase access in/out of the communities. <i>After having conversations and</i> <i>reviewing feedback provided, this seemed to imply accessible "multimodal"</i> <i>options, such as expanded walkways and bicycle paths and accessible transit</i> <i>options.</i>		
Impacts Addressed	Helps address the lack of safe, reliable ADA-accessible (and multimodal) options within the communities.		
Ties to the Authorization	Addresses a direct impact of the existing lock because communities are separated by major infrastructure that does not currently have ADA- accessible options for crossing, and the direct social impact to community cohesion.		
Environmental Justice Indicator Addressed	 EJScreen: Health Disparities: Persons with Disabilities Critical Service Gaps: Transportation Access, Socioeconomic Indicators: Percent Low Income CEJST: Transportation: Transportation Barriers 		





Potential	What are the most needed ADA-accessible transportation options or
Operational Considerations	accommodations (bus, sidewalks, paratransit, accessible van/bus service line, etc.)? Could this be part of the Transportation Management Plan?
Constact actions	ADA accessibility was not considered in the 1995 CIMP/ 1997 Evaluation
Origin of Idea	Report. Community stewards expressed the need for ADA-accessible transportation options across the canal during listening session 1.
Phase 2 Considerations	The expansion of sidewalks, pedestrian bridges, and wheelchair accessibility was mentioned 26 times during Phase 2 through formal comments in person and online and in-person interactive activities.

Potential Measure	Expanded Walkways and Bicycle Paths
Definition	Provide additional sidewalks and bicycle paths as transportation options within the communities, including across the new bridge.
Impacts Addressed	This would help address the lack of bicycle and/or pedestrian-accessible transportation options within the communities.
Ties to the Authorization	Addresses indirect social impacts to community cohesion and economic opportunity.
Environmental Justice Indicator Addressed	 EJScreen: Critical Service Gaps: Transportation Access Health Disparities: Low Life Expectancy, Heart Disease, Asthma, Persons with Disabilities Socioeconomic Indicators: Percent Low Income CEJST: Transportation: Transportation Barriers, Diesel Particulate Matter Exposure, Traffic Proximity and Volume Workforce Development: Low Median Income, Poverty, Unemployment Health: Asthma, Diabetes, Heart Disease, Low Life Expectancy
Potential Operational Considerations	Where are expanded walkways and/or bicycle paths needed most? How could this measure work to support other feedback related to economic opportunity and link job opportunities? What analysis has been done already and what is in the works through the City of New Orleans Planning Department and non-profits? How does this compare to what has been requested from the community?
Origin of Idea	Biking/walking paths were brought up in the 1995 CIMP/ 1997 Evaluation Report. During the Phase 1 listening session, community stewards expressed the need for people without cars to have transportation options.
Phase 2 Considerations	 People noted the need for expanded bike paths and protected bike paths 46 times through in-person and virtual formal comments and in-person interactive activities. Participants specified the following locations, grouped by neighborhood: St. Claude: Along Mississippi River, St. Claude Ave.





 Bywater: Along Mississippi River, St. Claude Ave., Poland Ave., Chartres St., on St. Claude Ave. Bridge, Poland Ave. between N. Claiborne Ave. and N. Robertson St., Bartholomew St. between N. Claiborne Ave. and N. Robertson St., Congress St. between N. Claiborne Ave. and N. Robertson St. Desire, St. between N. Claiborne Ave. and N. Robertson St. Desire, St. between N. Claiborne St. and N. Robertson St., N. Claiborne Ave. along canal, pedestrian bike/bridge connecting Crescent Park and Holy Cross over canal Lower Ninth Ward: Along canal/Mississippi River, St. Claude Ave., on
 St. Claude Ave. Bridge, along Jourdan Ave., along Florida Ave. Holy Cross: Along canal/Mississippi River, St. Claude Ave. Bridge People noted the need for expanded pedestrian paths, crosswalks, and
sidewalks 26 times through in-person and virtual formal comments and in- person interactive activities. Participants specified the following locations, grouped by neighborhood: • St. Claude: St. Claude Ave.
 Bywater: St. Claude Ave., east end of N. Derbigny St., Bartholomew St. and Chartres St.
 Lower Ninth Ward: St. Claude Ave., Jourdan Ave. and N. Derbigny St., Fast Domino Ave. and St. Claude Ave.
 Holy Cross: St. Claude Ave., Sister St. and Dauphine St., Dauphine St. and Deslonde St., Fast Domino Ave. and St. Claude Ave.

New Phase 2 Potential Measure	Improve Traffic/Truck Route Management/Parking
Definition	Traffic improvements could include reducing traffic, reducing delays, truck route management during construction, parking management during construction, and traffic monitoring.
Impacts Addressed	Helps address anticipated traffic impacts.
Ties to the Authorization	Addresses a direct impact; addresses an indirect social impact.
Environmental Justice Indicator Addressed	 EJScreen: Critical Service Gaps: Transportation Access Health Disparities: Low Life Expectancy, Asthma, Persons with Disabilities Socioeconomic Indicators: Percent Low Income CEJST: Transportation: Transportation Barriers, Diesel Particulate Matter Exposure, Traffic Proximity and Volume Workforce Development: Low Median Income, Poverty, Unemployment





Potential Community Opportunity Plan of Action Page 20

Potential Operational Considerations	Where is traffic reduction needed most? What analysis has been done already and what is in the works? What land is available for additional parking/truck parking?
Origin of Idea	Feedback on improving traffic included formal comments from the open houses and virtual room, interactive mapping activities, and prioritization do activities.
Phase 2 Considerations	Improving traffic was noted as an idea nine times. Additionally, three comments noted improving truck routes and managing their impact, and three comments suggested enforcing bridge curfews.
	 Other suggestions to improve traffic included: Moving heavy industrial zoning to back of neighborhoods Improving transportation corridors Reconnecting the street grid Diverting the St. Claude Ave. Bridge traffic because of delays Improving the traffic light at Poland Ave. and Galvez St. Traffic issues were specifically documented at Poland Ave. toward Galvez St., left turns on St. Claude Ave., and on all bridges. Parking issues were also a noted concern. Increasing parking in the area and ensuring there is a parking plan throughout construction for trucks and the community were comments noted three times.

New Phase 2 Potential Measure	Road Improvements/Paving
Definition	Improve road conditions by repaving and making repairs.
Impacts Addressed	Helps address direct impacts to road condition.
Ties to the Authorization	Helps address direct, social impacts.
Environmental Justice Indicator Addressed	 EJScreen: Critical Service Gaps: Transportation Access Socioeconomic Indicators: Percent Low Income CEJST: Transportation: Transportation Barriers, Diesel Particulate Matter Exposure, Traffic Proximity and Volume Workforce Development: Low Median Income, Poverty, Unemployment
Potential Operational Considerations	Who would be responsible for providing this service? Coordination needed with City of New Orleans, the Port, and LA Department of Transportation and Development.





Potential Community Opportunity Plan of Action Page 21

Origin of Idea	This transportation improvement was identified during the Phase 2 engagements through formal comments from the open houses and online and the in-person interactive activities.
Phase 2 Considerations	Road improvements were cited eight times. Specific locations included Benton St. and repaving all surrounding neighborhood streets. Truck traffic during construction was noted as a concern causing wear and tear on the streets three times.

New Phase 2 Potential Measure	Improve Train Crossings
Definition	Train crossing improvements would create safer connections throughout the neighborhoods and transportation network. Improvements can come in different forms, including grade crossing elimination, rerouting traffic, or upgrading signals, sidewalks, and gates.
Impacts Addressed	Helps address impacts to accessing the transportation network.
Ties to the Authorization	Addresses an indirect, social impact.
Environmental Justice Indicator Addressed	 EJScreen: Critical Service Gaps: Transportation Access Socioeconomic Indicators: Percent Low Income CEJST: Transportation: Transportation Barriers, Diesel Particulate Matter Exposure, Traffic Proximity and Volume Workforce Development: Low Median Income, Poverty, Unemployment
Potential Operational Considerations	Who would be responsible for providing this improvement? Coordination needed with City of New Orleans, railroad(s), and LA Department of Transportation and Development.
Origin of Idea	This transportation improvement was identified during the Phase 2 engagements through formal comments from the open houses and online.
Phase 2 Considerations	Relocating the train crossings in the communities was mentioned as one idea through an in-person formal comment. Additionally, creating a bridge on St. Claude Ave. in Bywater that passes over the railroad tracks was noted once in a virtual room formal comment.





New Phase 2 Potential Measure	Electric Vehicle Fast Charging Stations
Definition	Build fast charging stations for electric vehicles in the community.
Impacts Addressed	Building fast charging stations for electric vehicles promotes sustainable energy sources and helps reduce localized environmental pollution within the neighborhoods. They can also help increase business/foot traffic in the area.
Ties to the Authorization	Addresses an indirect, social impact.
Environmental Justice Indicator Addressed	 EJScreen: Critical Service Gaps: Transportation Access Health Disparities: Low Life Expectancy, Heart Disease, Asthma, Persons with Disabilities Socioeconomic Indicators: Percent Low Income CEJST: Transportation: Transportation Barriers, Diesel Particulate Matter Exposure, Traffic Proximity and Volume Workforce Development: Low Median Income, Poverty, Unemployment Health: Asthma, Diabetes, Heart Disease, Low Life Expectancy Energy: Energy Cost
Potential Operational Considerations	Who could be a local sponsor? Would these be public or private? Where would these be useful? How would these be maintained? Where would be the most beneficial locations to try and drive economic opportunities with their placement?
Origin of Idea	This idea was provided by the public via a formal comment from the open houses and feedback from the economic and quality of life interactive activities.
Phase 2 Considerations	Three comments included the desire for electric vehicle fast charging infrastructure.

Quality-of-Life Improvements

Potential Measure	Urban Community Garden
Definition	Urban community gardens are in public spaces or commonly held land and shared between community members. Community members can share in the responsibility of maintaining or have individual plots to maintain.
Impacts Addressed	Addresses the lack of food access, particularly fresh food and the affordability of such. Residents cited being cut off from the rest of New Orleans as well as ability to afford fresh food.
Ties to the Authorization	Addresses an indirect social impact of economic opportunity.





Potential Community Opportunity Plan of Action Page 23

	EJScreen:
Environmental Justice Indicator Addressed	 Critical Service Gaps: Food Desert, Transportation Access, Housing Burden Socioeconomic Indicators: Percent Low Income Health Disparities: Low Life Expectancies, Heart Disease, Cancer, Persons with Disabilities CEJST: Health: Diabetes, Low Life Expectancy Transportation: Transportation Barriers Workforce Development: Low Median Income, Poverty, Unemployment Housing: Lack of Green Space
Potential Operational	Who could be the local sponsor to run and maintain the garden? Where will the garden be located?
Considerations	the garden be located?
Origin of Idea	The 1995 CIMP/ 1997 Evaluation Report under Community Cohesion presents the idea of a community garden as an example of a community facility, but it was not mentioned explicitly for materials for Phase 1. However, the idea was brought up during listening session 1, Breakout B, along with multiple comments regarding the area being a food desert and the communities' need to be more self-sustaining.
Phase 2 Considerations	 19 indicators of desired greenspace, including community gardens, were documented. Specific urban garden locations included: Bywater: Wharf along canal/Mississippi River, end of Poland Ave. Lower Ninth Ward: Wharf along canal Holy Cross: Wharf along canal/Mississippi River, Jourdan Ave. and Dauphine St., Burgundy St. and Reynes St., Fats Domino Ave. and Dauphine St., Douglas St. and Forstall St. along canal, Douglas St. and Egania St. along canal
	The idea to turn empty lots into gardens and ball fields was noted two times. There may be a partnership opportunity with Garden on Marais (Elan Ministries) who may be impacted by the new St. Claude Bridge. The idea to buy the empty lot on the corner of Japonica St. and Marais St. was noted.

Potential Measure	Parks, Open Space, Playgrounds
Definition	Space dedicated to recreational use and aesthetic value generally characterized by natural landscape and recreation features.
Impacts Addressed	Addresses the desire for an emphasis on children's quality of life, provides space to get outside, and attracts other people across the canal.
Ties to the Authorization	Addresses an indirect social impact to community cohesion and economic opportunity.





	EJScreen:
Environmental	 Socioeconomic Indicators: Percent Low Income, Under Age 5
	 Pollution and Sources: Traffic Proximity
	 Critical Service Gaps: Transportation Access
	 Health Disparities: Low Life Expectancy, Heart Disease, Persons with Disabilities
Justice Indicator Addressed	Climate Change Data: Flood Risk, Sea Level Rise, 100-Year Floodplain CEJST:
	 Housing: Lack of Green Space, Historical Underinvestment
	 Workforce Development: Unemployment, Poverty, Low Median Income
	Climate Change: Expected Population Loss Rate
Potential	Who could be the local sponsor to run and maintain the park/open
Operational Considerations	space/playground? Where would the park/open space/playground be located?
Origin of Idea	The 1995 CIMP/ 1997 Evaluation Report presents the idea for parks/open space/playgrounds, and it was brought up as a desire by several community stewards during the Phase 1 listening sessions.
Phase 2 Considerations	 46 community ideas to create and maintain parks were documented. The need for youth areas, ADA accessibility, special needs accommodations, picnic areas, and playgrounds were specifically called out. Specific locations grouped by neighborhood include: Bywater: end of N. Rampart St., Poland and Dauphine St., Poland Ave. and Chartres St., N. Rampart St. along Mississippi River Lower Ninth Ward: Surekote Rd. near Jourdan Ave./N. Dorgenois St., Jourdan Ave. and N. Johnson St., Jourdan Ave. and N. Derbigny St., Florida Ave. and Roffignac St., Florida Ave. and Flood St., Florida Ave. and Tennessee St., Jourdan Ave. and N. Prieur St., Jourdan Ave. and N. Rocheblave St. Holy Cross: N. Peters and Angela St., Delery St. and Alhambra St., Andry St. and N. Peters St., Forstall St. and Douglas St., Deslonde St. and Royal St., Deslonde St. along canal/Mississippi River The desire for a dog park was mentioned two times through formal comments and informal comments at the quality-of-life station. Additional recreation areas for kayaking, ball fields, and fishing were also
	noted. Adding a black top and baseball field on the levee in Holy Cross was called out specifically, and maintaining access to the levee for recreation was





Potential Measure	Plantings
Definition	Clean out the canal to remove invasive species and encourage more native plantings to create more natural flood barriers.
Impacts Addressed	Improves quality of life in the communities by removing invasive species, encouraging native species, improving aesthetics, and creating more natural flood barriers.
Ties to the Authorization	Addresses an indirect impact.
Environmental Justice Indicator Addressed	 EJScreen: Socioeconomic Indicators: Percent Low Income Climate Change Data: Flood Risk, Sea Level Rise, 100-Year Floodplain CEJST: Climate Change: Projected Flood Risk, Expected Building Loss Rate, Expected Population Loss Rate Housing: Historical Underinvestment
Potential Operational Considerations	Would these plantings require maintenance, and if so, who could be responsible for maintenance of plantings?
Origin of Idea	This idea originated from the Phase 1 listening sessions (Group B). Although one person brought it up, others supported it because they were focused on concerns of climate change and the lack of addressing climate change in the overall study and COPA. Cattails were specifically mentioned as one species to plant.
Phase 2 Considerations	Tree and general plantings were noted as ideas 12 times. All neighborhoods were called out as needing this. Plants that absorb water, native plantings, trees, shrubs, and other plantings for bird and insect habitat were specifically mentioned.

Potential Measure	Schools
Definition	Build schools in the communities so students do not have to bus to and from school or have parents commute across the canal every day to get children to and from school.
Impacts Addressed	Improves quality of life in the communities by removing transportation barriers to access schools and by increasing education opportunities within the communities.
Ties to the Authorization	Addresses an indirect social and cultural impact to economic opportunities and community cohesion.
Environmental Justice Indicator Addressed	EJScreen: • Critical Service Gaps: Transportation Access





	 Socioeconomic Indicators: Percent with Less Than High School Education, Unemployment Rate, Percent Low Income, Under Age 5, Limited English Speaking Health Disparities: Persons with Disabilities CEJST: Transportation: Transportation Barriers Housing: Historical Underinvestment
Potential Operational Considerations	What types of schools are needed in the neighborhood? Who could be the local sponsor to run and maintain the school? Would the school district consider this? What other indirect services are needed to make this a possibility?
Origin of Idea	The idea for building new schools was brought up during listening session 1; however, school crossings is an idea found in the 1995 CIMP/ 1997 Evaluation Report.
Phase 2 Considerations	While this idea was not explicitly listed in any materials during Phase 2 engagements, rebuilding schools in the neighborhoods and increasing funding for educational spaces was documented as an idea three times.Additional ideas included adding a phlebotomy program at MLK Elementary- High School, creating a fine arts school to train students to rebuild and repair historic properties, improving access to schools, and creating a school designed to teach and train needed trades to help with local hiring. These additional considerations came from formal comments and informal comments at the quality-of-life station and economic station.

Potential Measure	Police Substation in the Community
Definition	Establish and operate a police substation within the communities.
Impacts Addressed	Improves quality of life in the communities by increasing safety and removing transportation barriers for emergency personnel.
Ties to the Authorization	Addresses an indirect social impact to community cohesion and economic opportunity.
Environmental Justice Indicator Addressed	 EJScreen: Socioeconomic Indicators: Persons with Disabilities, Over Age 64 Critical Service Gaps: Transportation Access CEJST: Transportation: Transportation Barriers, Traffic Proximity and Volume Housing: Historical Underinvestment
Potential Operational Considerations	Coordination with New Orleans Police Department will be necessary. Where is a substation recommended? What types of services are needed (police, first responders, social work)?
Origin of Idea	The idea for building new police substations was brought up during listening session 1; however, increased police services in the area during construction





	is an idea found in the 1995 CIMP/ 1997 Evaluation Report under Community Cohesion.
Phase 2 Considerations	Increasing safety and police presence in the neighborhoods was noted 12 times. Increased police presence was documented as a way to help increase safety and reduce crime through formal in-person comments, virtual comments, and informal comments at the quality-of-life station.
	 Specific locations were called out for needing a police substation, grouped by neighborhood include: Lower Ninth Ward: St. Claude Ave. and Tennessee St., St. Claude Ave. and Jourdan Ave., St. Claude Ave. and Egania St., Sister St. and N. Villere St., Jourdan Ave. and N. Derbigny St., Florida Ave. and Andry St. between Surekote Rd. and Jourdan Ave./N. Dorgenois St., N. Claiborne Ave. and Reynes St., Urquhart St. and Tupelo St., N. Galvez St. and Fats Domino St. Holy Cross: St. Claude Ave. and Tennessee St.

Potential Measure	Healthcare Facility in the Community
Definition	Build a healthcare facility within the communities.
Impacts Addressed	Improves quality of life in the communities by increasing access to healthcare and reducing the transportation burden of having to cross the canal to get care.
Ties to the Authorization	Addresses a direct social impact created by dividing the communities and isolating them from the rest of New Orleans and the services within.
Environmental Justice Indicator Addressed	 EJScreen: Critical Service Gaps: Lack of Health Insurance, Transportation Access Socioeconomic Indicators: Percent Low Income, Over Age 64, Under Age 5, Unemployment Rate Health Disparities: Low Life Expectancy, Heart Disease, Asthma, Cancer, Persons with Disabilities CEJST: Transportation: Transportation Barriers Health: Asthma, Diabetes, Heart Disease, Low Life Expectancy Workforce Development: Low Median Income, Poverty, Unemployment
Potential Operational Considerations	What kind of healthcare facility is recommended (urgent care, hospital, emergency care center, or something hybrid) and where should it be located? Who could be the local sponsor of the facility?
Origin of Idea	The idea for building a new healthcare facility was brought up during listening session 1; however, increased emergency medical services during





	construction is an idea found in the 1995 CIMP/ 1997 Evaluation Report under Community Cohesion.
Phase 2 Considerations	 Healthcare facilities (including urgent care, pharmacy, mental health, and drug rehab facilities) were mentioned 12 times in general in the Lower Ninth Ward and at these specific locations, grouped by neighborhood: St. Claude: St. Claude Ave. and Lesseps St. Bywater: Poland Ave. and Royal St., St. Claude Ave. and Poland Ave. Lower Ninth Ward: St. Claude Ave. and Fats Domino Ave., N.Claiborne Ave. and Forstall St. Holy Cross: St. Claude Ave. and Fats Domino Ave., Tennessee St. and N. Rampart St., St. Maurice Ave. and Royal St.

Potential Measure	Programming for Youth
Definition	Provide opportunities to youth in the community through educational, recreational, and skill-building programs and activities.
Impacts Addressed	Improves quality of life in the communities by empowering youth and providing youth the opportunity to build skills.
Ties to the Authorization	Addresses an indirect social and cultural impact.
Environmental Justice Indicator Addressed	 EJScreen: Socioeconomic Indicators: Percent Low Income, Under Age 5 Critical Service Gaps: Transportation Access, Broadband Gaps CEJST: Transportation: Transportation Barriers Workforce Development: Unemployment, High School Education, Low Median Income, Poverty
Potential Operational Considerations	What kind of programming is desired? Who could be the local partner to operate the programs?
Origin of Idea	Youth programming was not considered in the 1995/1997 CIMP. Community stewards expressed the desire for youth programming during listening session 1.
Phase 2 Considerations	Additional detail was provided during Phase 2: youth services, spaces, and programs for swimming, music lessons, sports, etc. were noted four times. Ideas to partner with the Music Box Village and New Orleans Career Center were noted.





Potential Measure	Green Infrastructure
Definition	Green infrastructure helps absorb stormwater and flooding and can be incorporated into a community at different scales. Examples could include permeable pavement or surfaces, landscaping or green space to store or infiltrate water, or a wetland or rain garden.
Impacts Addressed	Green infrastructure helps address flooding and climate change concerns. It also can help provide cleaner air and water, diverse habitat, and can increase green space.
Ties to the Authorization	Addresses an indirect impact.
Environmental Justice Indicator Addressed	 EJScreen: Climate Change Data: Flood Risk, Sea Level Rise, 100-Year Floodplain CEJST: Housing: Lack of Green Space, Historical Underinvestment, Housing Cost, Low Income Climate Change: Projected Flood Risk, Expected Building Loss Rate
Potential Operational Considerations	Who could be the local sponsor to manage and maintain the green infrastructure? Where should it be located?
Origin of Idea	Several community stewards expressed the need for green infrastructure during listening session 1 related to concerns about flooding.
Phase 2 Considerations	 Green infrastructure was noted as a need 11 times. These specific locations were mentioned: Bywater: Poland Ave. and Dauphine St., along canal off of N. Rampart St., pedestrian bike/bridge connecting Crescent Park and Holy Cross over canal Lower Ninth Ward: Florida Ave. and Tennessee St., Florida Ave. and Flood St., Florida Ave. and Roffignac St., Jourdan Ave. and N. Rocheblave St., Jourdan Ave. and N. Johnson St., Surekote Rd. near Jourdan Ave./N. Dorgenois St. Holy Cross: Dauphine St. and Sister St., Dauphine St. and Deslonde St., pedestrian bike/bridge connecting Crescent Park and Holy Cross over canal, Dauphine St. and Sister St., Dauphine St. and Deslonde St.

Potential Measure	Climate Change Plan
Definition	A climate action plan is a detailed and strategic framework for measuring, planning, and reducing climate change impacts.
Impacts Addressed	A climate change plan can target addressing a variety of climate change impacts, including greenhouse gas emissions, flooding, severe storms, and more.





Ties to the Authorization	Addresses an indirect impact.
Environmental Justice Indicator Addressed	 EJScreen: Climate Change Data: Flood Risk, Sea Level Rise, 100-Year Floodplain CEJST: Housing: Lack of Green Space, Historical Underinvestment, Housing Cost, Low Income Climate Change: Projected Flood Risk, Expected Building Loss Rate Energy: Energy Cost
Potential Operational Considerations	Who could be a local sponsor to develop and track progress? The City has a Climate Action Plan; is there a need for a localized one?
Origin of Idea	Community stewards expressed the need for a climate change plan during listening session 1 related to concerns about flooding.
Phase 2 Considerations	Concerns about flooding and climate change were documented through 20 formal comments. However, the specific mention of a Climate Change Plan was not brought up during Phase 2.

New Phase 2 Potential Measure	Retail, Restaurants, and Grocery Stores
Definition	Expand retail options, restaurants, cafés, and grocery stores in the communities.
Impacts Addressed	Helps address lack of access to businesses, jobs, food options, and recreation
Ties to the Authorization	Addresses an indirect social impact.
Environmental Justice Indicator Addressed	 EJScreen: Critical Service Gaps: Transportation Access, Food Desert Health Disparities: Low Life Expectancy, Heart Disease, Asthma, Persons with Disabilities Socioeconomic Indicators: Percent Low Income CEJST: Transportation: Transportation Barriers, Diesel Particulate Matter Exposure, Traffic Proximity and Volume Workforce Development: Low Median Income, Poverty, Unemployment Health: Asthma, Diabetes, Heart Disease, Low Life Expectancy
Potential Operational Considerations	Where are these facilities recommended? Who could be the local sponsor or partner?





Potential Community Opportunity Plan of Action Page 31

Origin of Idea	Feedback included formal comments from the in-person open house and Gather virtual room, and feedback from the interactive activities including the quality-of-life and economic stations.
Phase 2 Considerations	The need for grocery store options in close proximity was noted nine times. Residents specifically characterized the need for healthy food, affordable options, and local produce. The desire for more restaurants and cafés within the communities was also noted four times. The addition of more retail options was also documented.

New Phase 2 Potential Measure	Beautification/Street Cleaning/Streetlights/Wayfinding Signage
Definition	Improve the communities through neighborhood clean-up, reduce vacant lots, clean streets, and add streetlights and signage.
Impacts Addressed	Improves quality of life in the communities by beautifying the community and improving aesthetics, safety, and wayfinding in the area.
Ties to the Authorization	Addresses an indirect social and cultural impact.
Environmental Justice Indicator Addressed	 EJScreen: Critical Service Gaps: Transportation Access Health Disparities: Low Life Expectancy, Heart Disease, Asthma, Persons with Disabilities Socioeconomic Indicators: Percent Low Income CEJST: Transportation: Transportation Barriers, Diesel Particulate Matter Exposure, Traffic Proximity and Volume Workforce Development: Low Median Income, Poverty, Unemployment Health: Asthma, Diabetes, Heart Disease, Low Life Expectancy
Potential Operational Considerations	Who would be the local sponsor to maintain the street cleaning/ beautification program? Who would provide/ maintain streetlights and signage?
Origin of Idea	Feedback included formal comments from the in-person open house and Gather virtual room, and feedback from the interactive activities including the priorities activity and the transportation and cultural resources stations.
Phase 2 Considerations	Creating a program to keep the streets in the community clean was a new idea in Phase 2. The beautification of St. Claude Ave., including removing excess concrete and vacant lots, was mentioned five times. Additional aesthetic improvements included adding street pole banners and location signage. Streetlights were also suggested seven times.





New Phase 2 Potential Measure	Adding Fiber-Optic Internet to Communities
Definition	Adding fiber-optic internet connects homes and businesses to faster internet connections.
Impacts Addressed	Adding fiber can help increase property value, attract businesses, add bandwidth, and provide reliability of internet connection, opening up opportunities to work from home.
Ties to the Authorization	Addresses an indirect social impact.
Environmental Justice Indicator Addressed	 EJScreen: Socioeconomic Indicators: Percent Low Income, Unemployment Rate, Less than High School Education Critical Service Gaps: Housing Burden, Broadband Gaps CEJST Housing: Historical Underinvestment, Housing Cost, Low Income Workforce Development: Low Median Income, Poverty, Unemployment, High School Education
Potential Operational Considerations	Who could be a local service provider?
Origin of Idea	Feedback came from the in-person open houses interactive activities including the quality-of-life station and priorities activity.
Phase 2 Considerations	Two comments noted adding fiber-optic internet as an idea.

Economic Opportunities

Potential Measure	Job Skills Training Opportunities; Local Employment Opportunities
Definition	Provide training opportunities that encourage career placement and hire people living in the communities to work on the project construction. This could include welding and other needed crafts/trades.
Impacts Addressed	Training and educating community members to allow them to be a part of the workforce for the new lock, helping address concerns about lack of income and future career growth.
Ties to the Authorization	Water Resources Development Act (WRDA) 1996 Section 844 (b) states, "The Secretary is directed to make a maximum effort to assure the full participation of members of minority groups, living in the affected areas, in the construction of the replacement or additional lock and connecting channels authorized by subsection (a) of this section, including actions to encourage the use, wherever possible, of minority-owned firms."





Potential Community Opportunity Plan of Action Page 33

Environmental Justice Indicator Addressed	 EJScreen: Socioeconomic Indicators: Unemployment, Percent Low Income, Less Than High School Education Critical Service Gaps: Transportation Access CEJST: Transportation: Transportation Barriers Workforce Development: High School Education, Unemployment, Low Median Income, Poverty
Potential Operational Considerations	How will the training be implemented? Who could be the local sponsor to implement it?
Origin of Idea	The 1995 CIMP/ 1997 Evaluation Report, under Economic Opportunity, provides the idea of job skills training. Additionally, the need for economic opportunities was brought up multiple times in the listening sessions, including during the facilitated prioritization exercises and small group discussion.
Phase 2 Considerations	Funding job skills training to prepare youth and other members for the workforce that will be needed was noted as an idea three times. Types of training mentioned include cybersecurity, job placement, programming, welding, engineering, and carpentry. Partnering with schools and trades in the area was noted as a way to do this. Additionally, partnering with Music Box Village was mentioned four times and the New Orleans Career Center at the Sanchez Center was mentioned once.
	Additional ideas included increasing local employment to allow money to flow back into the neighborhoods. Hiring local contractors and bridge operators were specific ideas mentioned.

Potential Measure	Business Assistance
Definition	This could include seed money for establishing a business assistance/development program, helping businesses with leases, or monetarily compensating businesses affected by construction.
Impacts Addressed	Small business assistance would help address impacts to businesses during construction, including profit loss and staffing shortages.
Ties to the Authorization	Addresses a direct impact; addresses an indirect social and cultural impact.
Environmental Justice Indicator Addressed	 EJScreen: Socioeconomic Indicators: Unemployment, Percent Low Income, Less Than High School Education Critical Service Gaps: Transportation Access, CEJST:





Potential Community Opportunity Plan of Action Page 34

	 Transportation: Transportation Barriers Workforce Development: High School Education, Unemployment,
	Low Median Income, Poverty, Traffic Proximity and Volume
Potential Operational Considerations	Who could be the local sponsor to run the program? What kind of business assistance is most needed? How and when would businesses be selected? Would we identify impacted businesses in advance and invite them to participate in advance of construction? Is a revolving fund an option for assistance distribution?
Origin of Idea	The 1995 CIMP/ 1997 Evaluation Report, under Economic Opportunity and Community Cohesion, provides the idea of small business assistance. Additionally, the need for economic opportunities, including small business assistance, was brought up multiple times in the listening sessions, including during the facilitated prioritization exercises and small group discussion.
Phase 2 Considerations	Small business development and assistance, including training opportunities, more funding, seed money, grants, and bonding capacity assistance was noted as an idea 13 times. Types of training mentioned include cybersecurity job placement, programming, welding, engineering and design, and carpentry. Partnering with schools and trades in the area was noted as a way to do this. Additionally, partnering with Music Box Village was mentioned four times and the New Orleans Career Center at the Sanchez Center was mentioned once.
	Four additional comments noted the importance of increasing local businesses in communities and helping them with incentives. Other ideas included forming a neighborhood board to distribute business grants, subsidizing new construction to attract new businesses, and creating a commercial corridor program.

Potential Measure	Splash Pad/Pool
Definition	Splash pads are outdoor play areas with sprinklers, fountains, nozzles, and other devices or structures that spray water.
Impacts Addressed	Addresses the need for green infrastructure while also providing a reason for people to travel to these communities and support other local businesses.
Ties to Authorization	Addresses an indirect social impact.
Environmental Justice Indicator Addressed	 EJScreen: Socioeconomic Indicators: Unemployment, Percent Low Income, Under Age 5 Critical Service Gaps: Transportation Access CEJST: Transportation: Transportation Barriers Housing: Lack of Green Space





	 Workforce Development: High School Education, Unemployment, Low Median Income, Poverty Climate Change: Expected Population Loss Rate
Potential Operational Considerations	Who could be a local sponsor to run and maintain the facility?
Origin of Idea	The idea for a splash pad was brought up during listening session 1, Breakout B. The discussion was about community facility improvements but pivoted to be about an attraction to draw economic opportunity to the community.
Phase 2 Considerations	This was brought forward as an example in the Phase 2 boards under Economic Opportunities to create an outdoor recreational destination to draw people to the community. Creating a splash pad/pool was noted four times as an idea through two formal in-person comments and two interactive activities. One comment specifically mentioned the desire for a space for youth.

Potential Measure	Homeowner Assistance/Buyouts
Definition	Homeowner assistance could be defined as mortgage assistance for homeowners, financial support for homeowners facing hardships, first-type home buyer programs, or other types of assistance to support and increase homeownership.
Impacts Addressed	Addresses the desire for more homeowners in the community. It also helps mitigate gentrification as improvements are made in the community.
Ties to the Authorization	Addresses a direct impact; addresses an indirect social and cultural impact resulting from the effects of improvements in the community.
Environmental Justice Indicator Addressed	 EJScreen: Socioeconomic Indicators: Percent Low Income, Unemployment Rate, Less than High School Education Critical Service Gaps: Housing Burden CEJST Housing: Historical Underinvestment, Housing Cost, Low Income Workforce Development: Low Median Income, Poverty, Unemployment, High School Education Energy: Energy Cost Climate Change: Expected Building Loss Rate, Expected Population Loss Rate
Potential Operational Considerations	Who could be the local sponsor to maintain the homeowner assistance program? What kind of assistance would be most beneficial?
Origin of Idea	The need for increased homeownership in the community was brought up multiple times in the listening sessions, including during the facilitated prioritization exercises and small group discussion. "Buyouts" was added to





	this item during Phase 2 engagements based on public comments and the similar nature to other ideas within this category.
Phase 2 Considerations	Support for residents facing maintenance issues, home and foundation repairs, and financial challenges to afford them was noted four times. Additionally, purchasing homes from owners who want to sell was mentioned two times. Providing money to households directly and lowering interest rates were two other ideas mentioned. Creating a solar field to subsidize power bills was another idea. One comment noted they would like to see mitigation funds distributed at the beginning of the project.





Potential Measure	Affordable Housing	
Definition	Construct or provide affordable housing options in the community to help residents stay in the communities. Housing options could include single-family houses or multifamily housing for renters or owners.	
Impacts Addressed	Mitigates gentrification as improvements are made in the community, assists home buyers, allows more residents to stay in the community, and mitigates potential relocation impacts.	
Ties to the Authorization	Addresses a direct impact; addresses an indirect social and cultural impact.	
Environmental Justice Indicator Addressed	 EJScreen: Socioeconomic Indicators: Percent Low Income, Unemployment Rate Less than High School Education Critical Service Gaps: Housing Burden CEJST Housing: Historical Underinvestment, Housing Cost, Low Income Workforce Development: Low Median Income, Poverty, Unemployment, High School Education Energy: Energy Cost Climate Change: Expected Building Loss Rate, Expected Population Loss Rate 	
Potential Operational Considerations	Who could be the local sponsor to run the affordable housing program? What kind of affordable housing is most needed? What resources are most needed surrounding affordable housing to allow people to stay in the neighborhoods ([affordable] housing stock, grants/assistance money for housing, wrap-around services like homebuyer counseling, and financial literacy)?	
Origin of Idea	The need for affordable housing options in the community was brought up multiple times in the listening sessions, including during the facilitated prioritization exercises and small group discussion.	
Phase 2 Considerations	Increasing affordable housing and making homeownership more accessible were noted as formal and informal comments six times. Increasing the number of homes available and increasing Black home ownership were specifically mentioned.	





New Phase 2 Potential Measure	Credit Union	
Definition	Establishing a credit union in the communities could help build stronger and more resilient communities by promoting financial literacy, supporting local, sponsoring community events, and providing loans and grants.	
Impacts Addressed	Credit unions can help address the historic underinvestment and housing burden in these communities by providing lower interest loans and fees.	
Ties to the Authorization	Addresses an indirect social impact.	
Environmental Justice Indicator Addressed	 EJScreen: Socioeconomic Indicators: Percent Low Income, Unemployment Rate, Less than High School Education Critical Service Gaps: Housing Burden CEJST Housing: Historical Underinvestment, Housing Cost, Low Income Workforce Development: Low Median Income, Poverty, Unemployment, High School Education Energy: Energy Cost 	
Potential Operational Considerations	Who could be a local sponsor for establishing the credit union?	
Origin of Idea	Feedback included formal in-person comments from the open houses and interactive activity feedback from the prioritization activity.	
Phase 2 Considerations	Two comments noted establishing credit unions as a favorable community opportunity.	

Cultural Resources

New Phase 2 Potential Measure	Preserve Historical/Cultural Spaces and Neighborhood Character	
Definition	Preserve historically and culturally significant places to maintain neighborhood character.	
Impacts Addressed	Historic preservation promotes education about the past. It helps give a place a sense of identity, builds civic pride, and helps define the character of communities. It can also provide economic opportunity by drawing people to the community.	
Ties to the Authorization	Addresses indirect, social impacts.	
Environmental Justice Indicator Addressed	EJScreen: • Socioeconomic Indicators: Percent Low Income, People of Color CEJST	





	 Housing: Historical Underinvestment, Housing Cost, Low Income Workforce Development: Low Median Income, Poverty, Unemployment, High School Education
Potential Operational Considerations	Who could be responsible for identifying and preserving the locations?
Origin of Idea	Feedback included formal comments from the open houses and virtual room and in-person interactive activities.
Phase 2 Considerations	14 comments on preserving history were noted. These included preserving historical and cultural spaces, including the Florida Ave. Bridge, Battleground Baptist Church, TEP Center on St. Claude (Old McDonough 19), Bush Park (Fats Domino Ave.), St. Maurice Complex, and using the old lock house as a museum. Comments also included adding historical markers, adding a Hurricane Katrina memorial sculpture walk, and preserving the historic character of the bridge.

New Phase 2 Potential Measure	Oral Histories	
Definition	Preserving resident's stories through oral histories.	
Impacts Addressed	Collecting, preserving, and sharing oral histories transmits knowledge from one generation to the next and enhances our understanding of the past through sharing personal experiences.	
Ties to the Authorization	Addresses indirect, social impacts.	
Environmental Justice Indicator Addressed	 EJScreen: Socioeconomic Indicators: Percent Low Income, People of Color CEJST Housing: Historical Underinvestment, Housing Cost, Low Income Workforce Development: Low Median Income, Poverty, Unemployment, High School Education 	
Potential Operational Considerations	Who could be a local sponsor? How would resident's volunteer or be chosen?	
Origin of Idea	Phase 2 feedback included formal comments from the open houses, interactive activity feedback, and Gather virtual room input.	
Phase 2 Considerations	Two comments noted the desire to preserve history through collecting oral historied from residents. Mentioned topics included faith, art, and music.	





New Phase 2 Potential Measure	Public Art	
Definition	Displaying public artwork from local artists throughout the communities.	
Impacts Addressed	Public art adds beauty to spaces, educates, and commemorates important events and daily life. It also benefits local artists by providing jobs, exposure, and economic opportunity. It can increase property values and draw people to visit a community.	
Ties to the Authorization	Addresses indirect, social impacts.	
Environmental Justice Indicator Addressed	 EJScreen: Socioeconomic Indicators: Percent Low Income, People of Color CEJST Housing: Historical Underinvestment, Housing Cost, Low Income Workforce Development: Low Median Income, Poverty, Unemployment, High School Education 	
Potential Operational Considerations	Who could be a local sponsor or artist? Where is this most desired?	
Origin of Idea	Phase 2 feedback included formal comments from the open houses, interactive activity feedback, and Gather virtual room input.	
Phase 2 Considerations	Two comments noted the desire for public art in the communities, especially local art. One additional idea was for a Hurricane Katrina memorial sculpture walk.	





Appendix A: Phase 1 Invite and Attendee Lists

August 9, 2023 Listening Session

Attendees

Name	Organization	Neighborhood
Jessica Peterson	Antenna New Orleans	Bywater
Alfredo Perez	Holy Cross Neighborhood Association	Holy Cross
Bette Perez	Holy Cross Neighborhood Association	Holy Cross
Gaynell Brady	L9WHA	Lower Ninth
Keisha Henry	L9EDD	Lower Ninth
Otis Tucker	L9EDD	Lower Ninth
CJ Marbley	New Orleans East Hospital	Lower Ninth
Daneeta Jackson	Marigny Neighborhood	Maringy/Upper Ninth
Fred Goodrich	N/A	St. Claude
Teresa Reiger	Elan Ministries	St Claude
Katherine Prevost	Bunny Friend Neighborhood Association Incorporated	Upper Ninth

RSVPs that did not attend:

Name	Organization	Neighborhood
Michael Hecht	GNO Inc	Citywide
Daniel Green	St. Maria Goretti	Citywide
Lang Le	Viet	City Wide
Elizabeth Soychack	Climate Reality Project	Citywide
Josh Benitez	Common Ground Relief	Lower Ninth
Charlotte Clark	Common Ground Relief	Lower Ninth
Willie Calhoun	Lower Ninth Neighborhood Association	Lower Ninth
Arthur Johnson	Lower Ninth Center for Sustainable Engagement & Development	Lower Ninth / Bywater

Key Staff:

Name	Organization	Role
Lauren Boudreaux	Bright Moments	Hostess
Timolynn Sams	Bright Moments	Facilitator
Morgan Valerie	Bright Moments	Facilitator
Amy Livingston	CDM Smith	Notetaker
Jessica Addison	CDM Smith	Notetaker
Nikolaus Richard	USACE	Subject Matter Expert





Matt Roe	USACE	Subject Matter Expert
----------	-------	-----------------------

August 10, 2023 Listening Session

Attendees

Name	Organization	Neighborhood
Tap Bui	SONG Community Dev. Corp	Citywide
Ronald Coleman	NAACP	Citywide
Kalie Falls	Musicians Clinic	Citywide/Lower Ninth
Marie Farve	Total Community Action	Citywide/Bywater
Scott Howard	NOLA Parks for All	Citywide
John Koeferl	Citizens Against Widening the Industrial Canal (CAWIC)	Citywide
LouAnne White	Louvis Services	Citywide/Lower Ninth
Peter Waggoner	Greater New Orleans Inc	Citywide
Jeff Treffinger	CAWIC	Holy Cross
Rollin Black	Lower 9 Center for Sustainable Engagement & Development	Lower Ninth
Tyrone Jefferson	Abundant Life Tabernacle	St. Claude
Josh Lewis	Situated Ecologies	Other

RSVPs that did not attend

Name	Organization	Neighborhood
Bradon Boutin	Neighborhood Engagement	Citywide
Jessica Dandrige	The Water Collaborative of Greater New Orleans	Citywide
Fred Luter, Jr.	Franklin Avenue Baptist Church	Citywide
Tyronne Walker	Urban League	Citywide
Margurerite Doyle-Johnson	Upper Ninth Ward Florida Association, INC	Upper Ninth Ward

Key Staff

Name	Organization	Role
Lauren Boudreaux	Bright Moments	Hostess
Timolynn Sams	Bright Moments	Facilitator
Morgan Valerie	Bright Moments	Facilitator
Amy Livingston	CDM Smith	Notetaker
Jessica Addison	CDM Smith	Notetaker
Nikolaus Richard	USACE	Subject Matter Expert
Matt Roe	USACE	Subject Matter Expert





Appendix B: Phase 1 Listening Session Materials

Boards available in person, in handout, and online





COMMUNITY OPPORTUNITIES PLAN OF ACTION







O COMMUNITY IMPROVEMENT IDEAS OVERVIEW					
Place three dots on your top community improvement ideas					
Noise Reduction	Quality of Life Improvements	Economic Opportunities			
Transportation and Traffic Improvements	Cultural Resources Documentation	Your Ideas Here!			
Element VI. Janne Gana Man Gana Janne	COMMUNITY OPPORTUNITIES PLAN OF ACTION				





COMMUNITY OPPORTUNITIES PLAN OF ACTION

As of August 2023































Appendix C: Phase 1 Feedback

Formal In-person Comments

Th	e Community Opportunities Plan of Action Comment Sheet August 2023
IAME:	FIRST Name Last Name
ORGANIZATION:	1
ADDRESS:	Street/Route City State Zip Code
NEIGHBORHOOD:	Bywater Holy Cross Lower Ninth Ward 🖾 St. Claude UP
PHONE NUMBER:	
	Please check box if you wish to receive project updates via email 🕅
EMAIL ADDRESS: What are Three Prio 1 シュドロでは	rities for Improvements Needed In Your Neighborhood? / comคบพารรู้ คอนเวิเพร
EMAIL ADDRESS: What are Three Prio 1. <u>SAFETY</u> 2. <u>STREET 1</u>	ities for Improvements Needed In Your Neighborhood? /community policing INPASTINUTING UPG RADES & REPAIRS
EMAIL ADDRESS: What are Three Prio 1. <u>SAPETY</u> 2. <u>STREET 1</u>	rities for Improvements Needed In Your Neighborhood? / comคบพารรู้ คอนเวิเพร
EMAIL ADDRESS: What are Three Prio 1. <u>SAFETY</u> 2. <u>STREET 1</u> 3. <u>INTROVE</u> Additional Commen	rities for Improvements Needed In Your Neighborhood? /comAuxity policing iNPASTructing upg RADES & REPAIRS D STREET LigHTING
EMAIL ADDRESS: What are Three Prio 1. <u>SAFETY</u> 2. <u>STREET 1</u> 3. <u>INTROVE</u> Additional Commen Consider A	TION FOR THE HEALTH AND WELL BEING
EMAIL ADDRESS: What are Three Prio 1. <u>SAFETY</u> 2. <u>STREET 1</u> 3. <u>INTROVE</u> Additional Commen <u>Consider A</u> 0 F THOSE	rities for Improvements Needed In Your Neighborhood? /comAuxity policing iNPASTructing upg RADES & REPAIRS D STREET LigHTING
EMAIL ADDRESS: What are Three Prio 1. <u>SAFETY</u> 2. <u>STREET 1</u> 3. <u>INTROVE</u> Additional Commen <u>Consider A</u> 0 F THOSE	TION FOR THE HEALTH AND WELL BEING MOST IMPACTED BY THE PROJECT





	COMMUNITY OPPORTUNITIES
Th	e Community Opportunities Plan of Action Comment Sheet August 2023
NAME:	First Name Last Name
ORGANIZATION:	Lower ath Ward Horeounership Associt
ADDRESS:	Street/Route City State Zip Code
NEIGHBORHOOD:	Bywater Holy Cross Lower Ninth Ward St. Claude
PHONE NUMBER:	
EMAIL ADDRESS:	director@19wha.org
	Please check box if you wish to receive project updates via email
1. HOUS 2. HISTA 3. CALLA	ties for Improvements Needed In Your Neighborhood? MS ICA I DOCUMENTATS - ON THATHING
Additional Comments	
-	





Th	e Community Opportunities Plan of Action Comment Sheet August 2023
NAME:	Keisha Henry First Name Last Name
ORGANIZATION:	Lower nineth ward Economic development District
ADDRESS:	Street/Route City State Zip Code
NEIGHBORHOOD:	🔲 Bywater 💾 Holy Cross 🖾 Lower Ninth Ward 🔲 St. Claude
PHONE NUMBER:	
EMAIL ADDRESS:	Khenry Q Lowernine nota.com
What are Three Priori	Please check box if you wish to receive project updates via email
2. <u>Econo</u> 3. Trans	mic Development
Additional Comments	August 29th
D How do you would no You	ser exist.
3 Transparte 3 How to supp	y & project. ortismall business to service, survive.
Deannit to	substaining the neight-hood.
	<i>a</i>





The Community Opportunities Plan of Action Comment Sheet August 2023 NAME: C.J. Mathew First Name Last Name ORGANIZATION: New Owens Fast Handfull Address Fast Handfull ADDRESS: Street/Route City State Zip Co NEIGHBORHOOD: Bywater Holy Cross Lower Ninth Ward St. Claude PHONE NUMBER: EMAIL ADDRESS: Clubetney. Mathew Belley Butter Meddle and Clear St. Claude PHONE NUMBER: EMAIL ADDRESS: Clubetney. Mathew Belley Butter Meddle and Clear St. Claude PHONE NUMBER: Email Email St. Claude PHONE NUMBER: Email Email St. Claude PHONE NUMBER: Email Email St. Claude What are Three Priorities for Improvements Needed In Your Neighborhood? 1. Email Butter Halley Heatter 2. Gutter of Affer and Heatter Houster of Affer and Heatter Butter Additional Comments 3. Steem interval Steem interval Steem interval Steem interval			TY		
First Name Last Name ADDRESS: Image: Street/Route City State Zip Co NEIGHBORHOOD: Bywater Holy Cross Lower Ninth Ward St. Claude PHONE NUMBER: Image: Street/Route City St. Claude PHONE NUMBER: Image: St. Claude Image: St. Claude PHONE NUMBER: Image: St. Claude Image: St. Claude What are Three Priorities for Improvements Needed In Your Neighborhood? Image: St. Claude Image: St. Claude 2. Image: St. Claude Image: St. Claude Image: St. Claude Image: St. Claude 3. Image: St. Claude Image: St. Claude Image: St. Claude Image: St. Claude Image: St. Claude Image: St. Claude Image: St. Claude Image: St. Claude Image: St. Claude Please check box if you wish to receive project updates via email Image: St. Claude Image: St. Claude Image: St. Claude Image: St. Claude Image: St. Claude Image: St. Claude Image: St. Claude Image: St. Claude Image: St. Claude Image: St. Claude Image: St. Claude Image: St. Claude Image: St. Claude Image: St. Claude <t< th=""><th>Th</th><th>Comment Shee</th><th>et</th><th>tion</th><th></th></t<>	Th	Comment Shee	et	tion	
ORGANIZATION: New Delems Fast Hapful ADDRESS: Street/Route City State Zip Co NEIGHBORHOOD: Bywater Holy Cross Lower Ninth Ward St. Claude PHONE NUMBER: Bywater Holy Cross Lower Ninth Ward St. Claude PHONE NUMBER: Description Description Description Description EMAIL ADDRESS: County of you wish to receive project updates via email Description Description Vhat are Three Priorities for Improvements Needed In Your Neighborhood? 1. Email Address Description 2. Cumper Support for Marker Weighter Description Description Description 3. Breach of for Jop and Marker Weighter Description Description	NAME:	C. J. First Name	MAP	bleg	
Street/Route City State Zip Co NEIGHBORHOOD: Bywater Holy Cross Lower Ninth Ward St. Claude PHONE NUMBER: Image: Comparison of the state	ORGANIZATION:	New Dulems EA	st Hapita	1	
PHONE NUMBER: EMAIL ADDRESS: <u>Count new Markbley & Mar</u>	ADDRESS:	Street/Route	City	State Zip Coo	de ′
EMAIL ADDRESS: <u>Could they</u> , <u>Markbley</u> <u>OlCMCHealth</u> . Olg Please check box if you wish to receive project updates via email What are Three Priorities for Improvements Needed In Your Neighborhood? 1. <u>Economic</u> Support for Imarm and By touthesas 2. <u>Quantum of foromana markber</u> Healthy 3. <u>Show inframana withouts of Stability</u>	NEIGHBORHOOD:	Bywater Holy Cross	Lower Ninth Ward	St. Claude	
Please check box if you wish to receive project updates via email What are Three Priorities for Improvements Needed In Your Neighborhood? 1. <u>Economic Support for Indiana And Byconhessas</u> 2. <u>Annon of for and mether Hender</u> 3. <u>Show inframan and Working Sabadety</u>	PHONE NUMBER:		1.0	1 /10	
What are Three Priorities for Improvements Needed In Your Neighborhood? 1. <u>Congrice Support for IRANM And Britishesses</u> 2. <u>Quarter of fofo</u> and better Heighter 3. <u>Shem infuntation with Working Spolarty</u>	EMAIL ADDRESS:		1	10.90	_
	1. Econo 2. Querto 3. Bren	me Support for Trading	10	the second	
					-
					_

 \mathbf{v}





The Community Opportunities Plan of Action Comment Sheet August 2023				
NAME: Jessia Petusan First Name Last Name				
ORGANIZATION: Antonna/Paper Machine				
ADDRESS: Street/Route City State Zip Code				
NEIGHBORHOOD: Bywater Holy Cross Lower Ninth Ward St. Claude				
PHONE NUMBER:				
EMAIL ADDRESS: Publications Gantenna-Works				
Please check box if you wish to receive project updates via email				
What are Three Priorities for Improvements Needed In Your Neighborhood? 1. <u>transportantion: bill [walk / ADA compliance ccccss</u> 2. investment is <u>brainess as t culture that already exsist</u> 3. <u>Husingt basic life needs: money, field, howsing</u> Additional Comments <u>please be transparent about listening</u> <u>fession results!</u>				





The	Community Opportunities Plan of Action Comment Sheet August 2023
NAME:	First Name Last Name
ORGANIZATION:	Hog Crop Heybourd.
ADDRESS:	Street Route City State Zip Code
NEIGHBORHOOD:	Bywater Holy Cross Lower Ninth Ward St. Claude
PHONE NUMBER:	
EMAIL ADDRESS:	Please check box if you wish to receive project updates via email
What are Three Prioriti 1. Com 2. Com 3. Jyp Additional Comments Mininge	es for Improvements Needed In Your Neighborhood? nip Blight / imme fuil wal 3 chill Palin Substation Htal Josene.





*	
	(0
The	e Community Opportunities Plan of Action Comment Sheet August 2023
NAME:	Kalik Falls First Name Last Name
ORGANIZATION:	New Orleans Musicians Clinic
ADDRESS:	Street/Route City State Zip Code
NEIGHBORHOOD:	🔲 Bywater 🔲 Holy Cross 🔲 Lower Ninth Ward 🔲 St. Claude
PHONE NUMBER:	
EMAIL ADDRESS:	Community outreach enomal, org Please check box if you wish to receive project updates via email D
1. impao	ies for Improvements Needed In Your Neighborhood? I, how will the budgets be determined thent in communities, local businesses then of mental wellbeing, health access to other zones.
T suggest	we have more of these conversations
Was	Id be be great to reclue a
	comprehensive layout of the
techina	I side of the pridect.
	ove to hear about the corps
	ons to the problems we discussed.
	20





			10
Th	e Community Opportunities Comment Sheet August 2023	Plan of Action	
NAME:	Lou Anne First Name	White Last Name	
ORGANIZATION:	Louvis Services		
ADDRESS:	Street/Route	City State Zip Co	ode
NEIGHBORHOOD:	🔲 Bywater 🔲 Holy Cross 🖾 Lo	ower Ninth Ward 🔲 St. Claude	
PHONE NUMBER:			
EMAIL ADDRESS:			
	Please check box if you wish to receiv	e project updates via email	
What are Three Priori	ties for Improvements Needed In You	ur Neighborhood?	
Inung Therease	- hursing + # residents	i durbonat 0000	intervitos
for all b 3. Improve	1 C 1 1 1 1 1	zanbage pickup tre	sponse
Additional Comments	· · · · · · · · · · · · · · · · · · ·		
We are alve	liping niviling in th	e uner 9 +	
Will Dertal	unt the impact of	· will	
Concanies b	vant to invest.	1 20	
	out in the country	is that New Orl	eans
vile te des	sapen, be under wat	ter eventually. Is	the
	presnuces		
1 . 1	Alamon in 11	1-1-0/ 1011 AK	





			l
		NG TY TIES	
Th	e Community Opportunitie Comment Shee August 2023		
IAME:	JEFFREM First Name	TREFFINARA Last Name	
RGANIZATION:			
DDRESS:	Street/Route	City State Zip C	ode
EIGHBORHOOD:	Bywater Holy Cross		
HONE NUMBER:			
MAIL ADDRESS:	Please check box if you wish to rece	eive project updates via email 🔲	
hat are Three Prior	ities for Improvements Needed In Y	/our Neighborhood?	
	SAFENT - RISKS VS.		
2. SPECIF	E BUDRETS POR TARAET	ED ACTIONS	
3. MATCH	HA FUNDS FOR BUDGE	T SHORTFALLS	
ditional Comment	S		
- ton must	MONEY IS BEING OFFER	40	
30	BADAETS FOR MITIGATIC		, de D
AND BY			
	Plats with Strang Bu	DART SHORTFALLS	
ARE THE	RE PABLIC/LOR PART	MERSHIPS ?	
		E POSSIBLE.	
	RHERIG - MOVE PROJ		
	LERE IT IS FAL MORE 2		VE





*:			
			0
		ITY ITIES	
The	Community Opportuniti Comment She	et	-
	August 2023		
NAME:	to 14N	KOBIJERL	
	First Name	Last Name	
ORGANIZATION:	CAWIC		
ADDRESS:			
	Street/Route	City State Zip C	code
NEIGHBORHOOD:	Bywater 🔲 Holy Cross 🗍	Lower Ninth Ward 🔲 St. Claude	
PHONE NUMBER:			
EMAIL ADDRESS:			
EMAIL ADDRESS.	Please check box if you wish to rea	ceive project updates via email 🔲	
What are Three Prioritie	s for Improvements Needed In	Your Neighborhood? SMBNT OF LOCK	PRATECT
1. ACCOUN	-1BU HY	SWBNI OF WUN	
2. ACCOUN	TAVICIT INSTICE CAR	USIDERATION WITH	IN PROJECT
3BNVINON/	ABRITIC SUBTICE OF		PIGUNDS
Additional Comments	- INDERTAKING	(INCH PRATECT) IN	WITTH
DANGEROU	UNDERTAKING	(LOCK THUPCI) 0	
HAMAGE WIT	H HUGE WERPECT	(LOCK PRAJECT) V FIED BY PRAJECT	HE RISKS
ITS "MITAC	SATION THAT IS N	101 DASPD ON TH	7
MAYDE BE	CAUSE TOO COS	ILI FOR FROU	
THAT 15 1	PROJECTS FEAT	Ry & PROJECT TI	KAT
AVOIDS TH	IS AND IS A	ABSORBED IN IT	5 OWN
ISOLATED CO	NSIDERATION,	YET A HISTORY	01-
MRG0 +	ARABLEMS FOR 1	POOR DISADVANTA	16BD





		TY	
Th	e Community Opportunitie Comment Shee August 2023	es Plan of Action	
NAME:	FONNE Colem	AN Last Name	
ORGANIZATION:	NAACP		
ADDRESS:	Street/Route	City State Zip	Code
NEIGHBORHOOD:	Bywater Holy Cross	Lower Ninth Ward 🔲 St. Claud	le
PHONE NUMBER:			
EMAIL ADDRESS:	Please check box if you wish to rec	eive project updates via email 🔲	
1. <u>BANK</u> 2. <u>Solar</u> 3. <u>Com</u>	ities for Improvements Needed In SING Rein Vest N - INVESTMENT M MUNITY INVOLER	Your Neighborhood? neit 2009 Act	Roup
Additional Comment	GRie, Health	2 RMINE	

.





	OPPORTUN	ITIES
Tł	e Community Opportuniti Comment She August 2023	et
IAME:	ALFRDS First Name	Pare- Last Name
RGANIZATION:		Schonhood Assoc
DDRESS:	Street/Route	City State Zip Code
EIGHBORHOOD:	🔲 Bywater 🕅 Holy Cross 🔲	Lower Ninth Ward 🔲 St. Claude
HONE NUMBER:		
MAIL ADDRESS:	Please check box if you wish to rec	eive project updates via email 🔟
That are Three Priori 1. <u>Economic</u> 2. Jacant L	ties for Improvements Needed In Y DEDEWPMONT ot ABATEMONT	Your Neighborhood?
That are Three Priori 1. Economic 2. Jacant L 3. BETTER A	ties for Improvements Needed In Y DEDE WOMANT ot ABATEMONT Loocacy on behalf of RS	Your Neighborhood?
That are Three Priori 1. <u>Economic</u> 2. <u>Jacant L</u> 3. <u>Berrer A</u> dditional Comments	ties for Improvements Needed In Y DEDEWPMONT ot ABATEMONT deacacy on behalf of R33	Your Neighborhood?
That are Three Priori 1. <u>Economic</u> 2. <u>Jacant L</u> 3. <u>Berrer A</u> dditional Comments	ties for Improvements Needed In Y DEDEWPMONT ot ABATEMONT deacacy on behalf of R33	Your Neighborhood?





Th	e Community Opportunities Plan of Action Comment Sheet
	August 2023
NAME:	Tyrane JetFanson First Name Last Name
ORGANIZATION:	Abanhant Life Tabernacle
ADDRESS:	
	Street/Route City State Zip Code
NEIGHBORHOOD:	Bywater Holy Cross 🕢 Lower Ninth Ward 🗍 St. Claude
PHONE NUMBER:	
EMAIL ADDRESS:	
	Please check box if you wish to receive project updates via email
What are Three Prior	ities for Improvements Needed In Your Neighborhood?
1. Stre	ets
2. Gpr	FF:t:
3.	
Additional Comments	S
	· · · · · · · · · · · · · · · · · · ·





	10
Th	e Community Opportunities Plan of Action Comment Sheet August 2023
NAME:	MARIE FARVE First Name
ORGANIZATION:	TCA (For Thelma French)
ADDRESS:	Street/Route City State Zip Code
NEIGHBORHOOD:	Bywater Holy Cross Lower Ninth Ward St. Claude
PHONE NUMBER:	Uper 9th word
EMAIL ADDRESS:	
	Please check box if you wish to receive project updates via email
What are Three Prior 1. Upon 1 2. J. fray 3.	ities for Improvements Needed In Your Neighborhood? mpromentisthe bock plan; with home be moved? Lemporary relacated; Where??
Additional Comment	S





	10
The	Community Opportunities Plan of Action Comment Sheet August 2023
NAME:	First Name Last Name
ORGANIZATION:	Song Community Revelopment Carporation
ADDRESS:	Street/Route / City State Zip Code
NEIGHBORHOOD:	Bywater Holy Cross Lower Ninth Ward St. Claude D New Man
PHONE NUMBER:	Faut
EMAIL ADDRESS:	tap @ songclc.org
	Please check box if you wish to receive project updates via email
What are Three Prioritie 1. 1. 2. 2.	es for Improvements Needed In Your Neighborhood? Aund for Img-Kum migrates (chauging of fels, tolls, etc.)
3.	
Additional Comments	





Gather Virtual Room Comments

ID	Entry Date	Neighborhood	Comment
W1	8/15/2023	Bywater	Are these ideas for community improvements relevant? Yes. But they have nothing to do with the lock replacement. Documents state that the two most important issues are navigation and the U.S. economy. Neither of these things are of interest to our communities. If we cannot withstand the 10+ years of this project with no consideration to climate change, then we won't be around to appreciate these benefits. Here are some things we'd like to know before we even get into the mitigation grab: * assurances that there will be no flooding risks due to poor planning and engineering (cf. MR-GO) * is there a real plan for hurricanes and flooding during all parts of this project? What is it? * Transparency: what is the project? As it stands now, it's a complete environmental disaster. * CLIMATE CHANGE is not even mentioned in these documents nor any other document I've read about this project. It's almost as if the Corps is not aware of Climate Change. How are you adapting to the reality of climate change? How will the plan change if climate change escalates, which it is already doing at the moment. * I would like to see this plan follow the 17 UN sustainable goals for economic development: https://www.un.org/sustainabledevelopment/climate-change/ Really, the most important thing is adaptation to climate change and sustainability. There is simply nothing about that in the Corps plan. And the fact that it is not mentioned means that the Corps does not have the community's best interest at heart. The documentation provided talks about the US economy and navigation. Which are most important for your community? Sustainability. Not to flood. People before profits.





Do you have other suggestions?

Leave the lock alone. If barges can't fit, go around. If it takes an additional 17 days, too bad. Surely, the loss of 17 days is less cost than continuous flooding and environmental damage that U.S. tax payers will endure.

Stop this project. It's absolutely ridiculous. It's not necessary. Instead of serving a for profit industry, start serving the neighborhoods that have borne the brunt of failed corps projects.

It's all hands on deck now. Stop trying to bribe us with a future that may or may not come, and deal with the problems this whole system has created.





W2	8/15/2023	Bywater	In their video, the corps literally said that the reason to do this was because it takes 17 days longer for barges to go around when the old lock is closed for repair. The benefits the video cited were "US economy" and "navigation." I really don't see the necessity of this project except for profit. The Corps would be putting lives in danger so that the navigation industry can make more money. In my opinion, literally everyone can go around, and we don't have to spend this billion. We could spend it instead on shoring up our flood protection and all of the cool things promised in these sessions. But, we simply do not need to replace this lock. Plus, that 17 days? It's going to shorten as climate change turns more of our land into water. Has anyone done research into how climate change will inevitably affect this project? In this meeting we were continuously assaulted with the mantra to "think long term." I would argue that is the Corps that is not thinking long term. How can you completely ignore climate change? "The impact of rising seas is already creating new sources of instability and conflict," said UN Secretary-General António Guterres, who opened the meeting. Noting that some nations' coastlines have already seen triple the average rate of sea level rise, he warned that, in the coming decades, low-lying communities – and entire countries – could disappear forever."
W3	8/15/2023	Lower Ninth, Bywater	My business is directly next to the lock. I am very concerned about potential noise. Noise levels during previous lock construction projects has been unbearable, and this current project is much larger in scope. I highly recommend they build their bigger lock elsewhere.



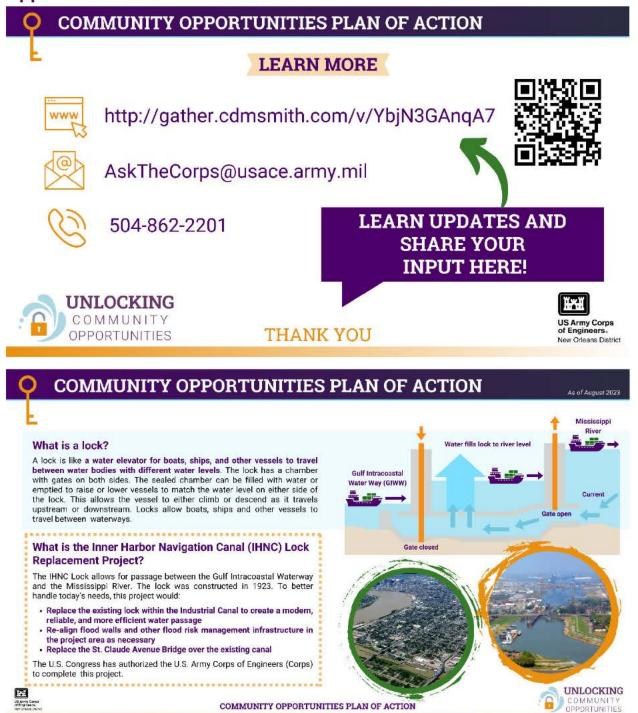


W4	9/11/2023 12:17	Lower Ninth Ward, Bywater	Nice try with your fancy PR spin for this project. I have all the information I need posted on the USACE. This project is not viable. People have serious concerns you are not addressing. It's all a pr stunt. Keep spending all this money on fancy looking presentations but we know this project only satisfied waterways industry and will do nothing for the communities affected. Why aren't you having public meetings anymore? Is it because you think public meetings create a mob mentality as found in the User Board minutes? Do you not like pushback and real community input that will disrupt your fantasy of a new lock?
W5	9/11/2023 12:18		This project only benefits industry. An industry that will be affected by drought and will shrivel up.
W6	9/11/2023 12:36	Lower Ninth Ward	None of these questions pertain to how most of the neighborhood feels: WE DO NOT WANT THIS PROJECT. IT ONLY BENEFITS INDUSTRY. WE WILL FIND WAYS TO RESIST.
W7	9/11/2023 12:49		There has been authorization but no funding of the actual construction since 1956. The only funding this project has received are these wasteful studies and PR campaigns. Can you explain why this project has not been funded other than these studies done every 10 years?





Appendix D: Phase 2 Materials



US Army Corps of Engineers New Orleans District



COMMUNITY OPPORTUNITIES PLAN OF ACTION

What is the Community Opportunities Plan of Action?

As part of the lock replacement project, funds will be available to build new features or implement other measures to address community needs and bolster community resiliency and quality of life in the surrounding neighborhoods to help offset impacts caused by the lock replacement.

The Community Opportunities Plan of Action will include a series of community listening sessions, meetings, and outreach to share accurate information about the lock replacement project with the adjacent neighborhoods and to gather community input and ideas about what projects and programs these neighborhoods would like to see implemented to increase community well-being, resiliency, and quality of life. The Corps wants your input to better understand your community's needs to help shape these special quality-of-life investments.



How will community improvements be selected?

The Corps will consider the following factors when developing the Plan and selecting community improvements:

- · Would the community improvement address an impact (direct or indirect) of the lock replacement?
- · How long would the community benefit?
- · How many community members would benefit from the community investment?
- · Would the community improvement be a better fit as part of the Traffic Mitigation Program that is also authorized as part of the lock replacement?
- · Could the project be technically or physically constructed? How would it be managed?

Your input will help us better understand how the proposed community improvements meet these criteria.



COMMUNITY OPPORTUNITIES PLAN OF ACTION



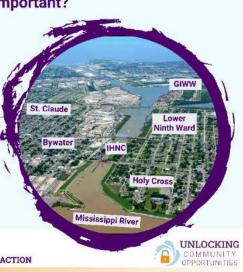
Why is the Inner Harbor Navigation Canal (IHNC) Important?

- Provides critical water passage for shipping in the U.S.
- · Joins some of the busiest and most important waterways for the U.S. economy
- · Provides economic benefit for New Orleans, Louisiana and the U.S.
- Allows boats, ships, and other vessels, assisted by tug boats, to pass from the Gulf Intracoastal Waterway (GIWW) to the Mississippi River

Did you know?

It would take an additional 17 days of transit time without the ability to pass through the IHNC

COMMUNITY OPPORTUNITIES PLAN OF ACTION

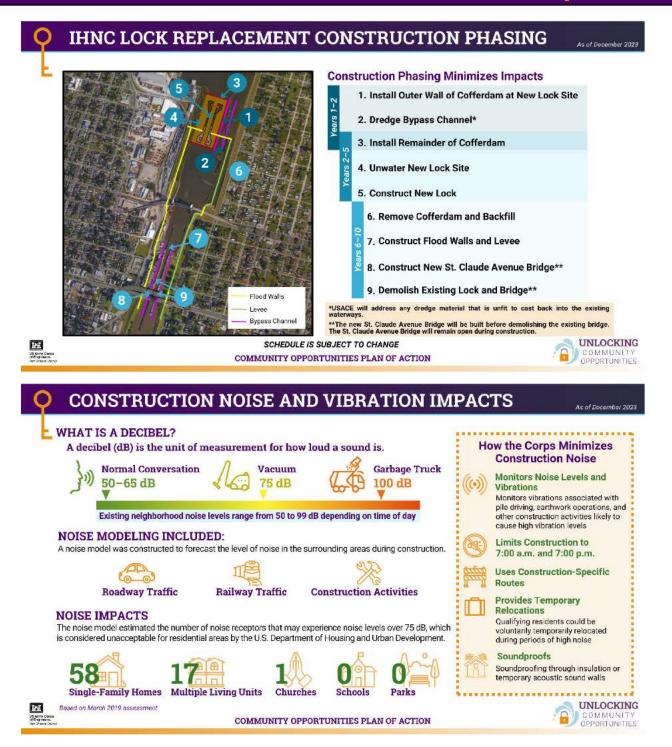




161

US Antis Carp of Engineers.















Appendix D Page D-5

RESIDENTIAL RIGHT-OF-WAY IMPACTS



WHY IS RIGHT-OF-WAY NEEDED?

The St. Claude Avenue Bridge is part of the existing lock structure, so it would also be demolished. When replaced, it would need to meet U.S. Coast Guard requirements.

ANTICIPATED RESIDENTIAL IMPACTS

The current bridge and ramp design would impact three homes. The number and location of anticipated residential impacts have not changed since the last design proposed in 2019.







Note: The St. Claude Avenue Bridge will be open during construction. The new bridge will be built before demolishing the existing bridge.

COMMUNITY OPPORTUNITIES

As of December 2023

UNLOCKING

COMMUNITY OPPORTUNITIES

QUALITY-OF-LIFE IMPROVEMENTS

Help us understand how these potential opportunities could best benefit your community

We heard the following ideas from community stewards. Which are most important for your community? Other suggestions? Who could be a local sponsor? Describe how you think these could be most successful.*



Urban Community Garden

Create community gardens in public spaces shared between community members



Parks, Open Space, Playgrounds Dedicate space to recreational use and the natural landscape



Plantings

Remove invasive species in the Central Wetlands and encourage more native plantings to create more natural flood barriers



IH.

US Ante Carp of Engineers. Climate Change/Green Infrastructure Enhance local climate change efforts by adding green infrastructure

*The Corps heard many ideas from the community. These are some ideas the Corps is exploring to move forward.

COMMUNITY OPPORTUNITIES PLAN OF ACTION



Programming for Youth Provide opportunities to youth in the community



building programs and activities Police Presence

Healthcare Access

within the communities

Encourage the establishment of a police substation within the communities

Promote healthcare opportunities (urgent care,

emergency care center, or something similar)

through educational, recreational, and skill-











COMMUNITY OPPORTUNITIES PLAN OF ACTION

Commemorate the old lock and bridge with historic markers and illustrate important history Where would you like to see this type of display?



IH.

US Ante Carp of Engineers.

ini

US Antin Carp

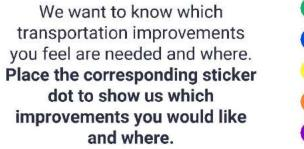


UNLOCKING

COMMUNITY OPPORTUNITIES

Ο COMMUNITY OPP	ORTUNITY PRIORITIZA	TION As of Docember 2023
Place three	e dots on your top community impro	vement ideas
Noise Reduction	Quality-of-Life Improvements	Economic Opportunities
Transportation and Traffic Improvements	Cultural Resources Documentation	Your Ideas Here!
Effect UR der gemann der gemann ver Jamit Annel	COMMUNITY OPPORTUNITIES PLAN OF ACTION	

TRANSPORTATION AND TRAFFIC IMPROVEMENTS











 \bigcirc



QUALITY-OF-LIFE IMPROVEMENTS

As of December 2023

We want to know which quality of life improvements you feel are needed and where. Place the corresponding sticker dot to show us which improvements you would like and where.





COMMUNITY OPPORTUNITIES PLAN OF ACTION









Community Opportunities Plan of Action SIGN-IN SHEET December 1/2, 2023



NAME (please print)

ARD

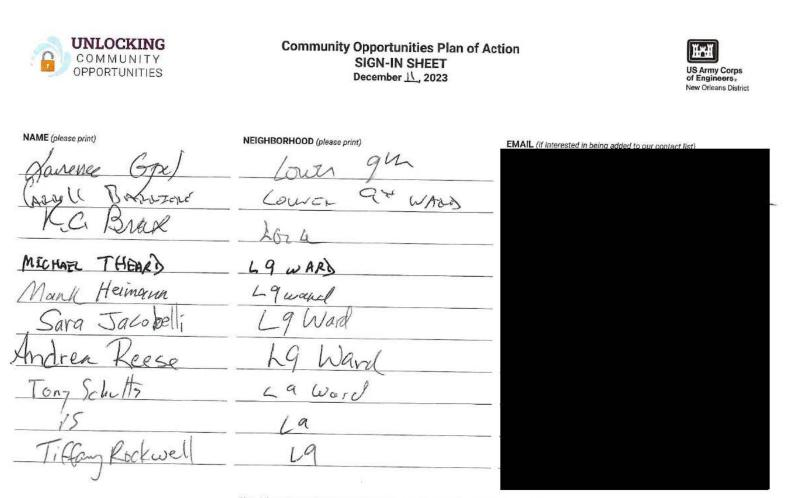
NEIGHBORHOOD (please print) NO

EMAIL (if interested in being added to our contact list)



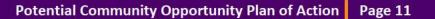


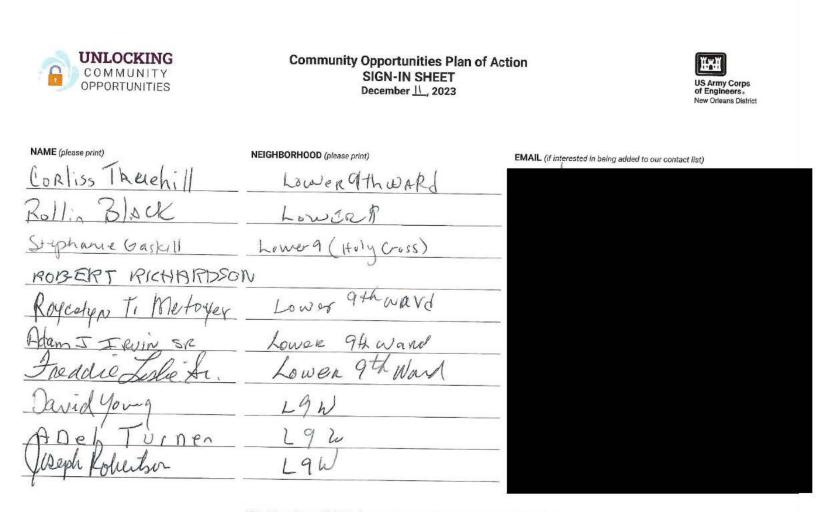
















I

COMMUNITY OPPORTUNITIES	Community Opportunities Plan of A SIGN-IN SHEET December <u>11</u> , 2023	ction US Army Corps of Engineers. New Orleans District
NAME (please print)	NEIGHBORHOOD (please print)	EMAIL (if interested in being added to our contact list)
WindoRhades	29	
Ronald RUSSEL	29	
VANES SA GUERINISER	49	
Momas WELSON	не	
Doron Daguan	L9	
Dan Krall	Chalmette	
Marco Anostolico	29	
Brooke Canddph	19	
DAVID GREGOR	vgper g	
WELDON ANTON Ne	1/9	







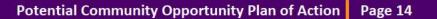
Community Opportunities Plan of Action SIGN-IN SHEET December <u>11</u>, 2023

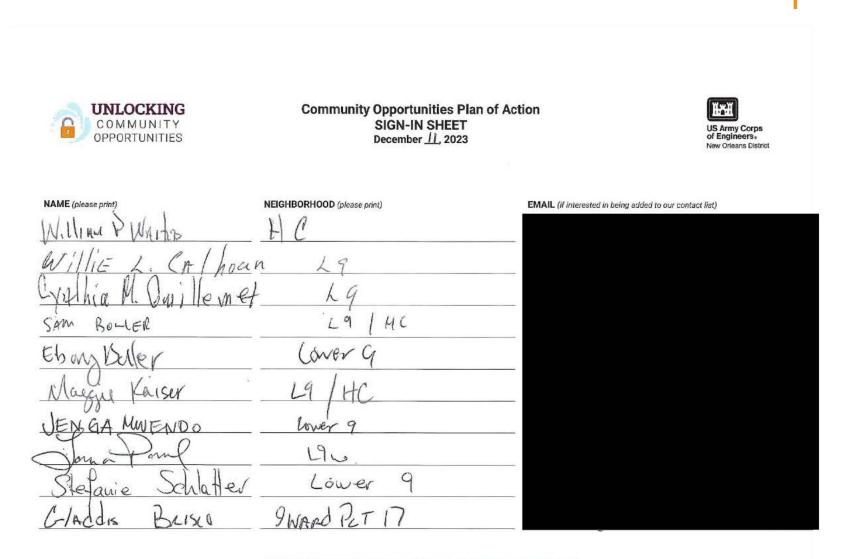


NAME (please print)	NEIGHBORHOOD (please print)	EMAIL (if interested in being added to our contact list)
Marks M Gosseder	-US water	
Dahia El-Shafei	Lg	
KGIEMAN	NARCP	
Jamie White	Lower Ninth	
Marshall Gocheno-r	Lower Ninth	
ROBORT WALKOR	HULY CRUSS/L9	
Lindsay Edwards	Lower Ninth	
Doveen P.	HC	
Melissa Milton	HC	
LEAN L-IKINS	HC	















Community Opportunities Plan of Action SIGN-IN SHEET December 11, 2023



NAME (please print)	NEIGHBORHOOD (please print)	EMAIL (if interested in being added to our contact list)
Malcolm Robinson	Lower 9th Wand	
BillEdwards (Storleck)	lower 9th Ward	
Lacy Allen	Lower ak	
Amity Fountain	LOWER 9	
John Koefer (
KEN HONER		
JACK LYKINS	HOLY CRUSS/L9	
Joe Brown	Bywater	
GALENGETIRidge Bran	N Lower9	
MARCUS BRONSON	Lower 9	
	6	






I

COMMUNITY OPPORTUNITIES	Community Opportunities SIGN-IN SHEI December <u>11</u> , 20	ET	US Army Corps of Engineers ₂ New Orleans District
NAME (please print) SAKALL DEBACHER NICOLLE PASACHE Ser Josliph Boure Arkene Madring Jenne for Viritoe Mary Erans Ridhar CASIMIRE	NEIGHBORHOOD (please print) 29 29 29 29 29 29 29 29 29 29 29 29 29	EMAIL (if interested in being added to our	contact list)





Potential Community Opportunity Plan of Action Page 17









Community Opportunities Plan of Action SIGN-IN SHEET December ___, 2023



NAME (please print)

NEIGHBORHOOD (please print)

a In 10AM

EMAIL (if interested in being added to our contact list)







OPERA HOUSE



Community Opportunities Plan of Action SIGN-IN SHEET December 2023



US Army Corps of Engineers. New Orleans District

NAME (please print)	NEIGHBORHOOD (please print)	EMAIL (if interested in being added to our contact list)
CHAISTEN RIGDES	7th WARD	
Juliz Jones	Byneater	
Erendan Turrill	Holy Cross	
BRIAN SMITH	Brw	
DISA FAATLANT	MARIGNY	
JAKK TREFFINGER	ST. JoHH	
Dance Sib,		
Alis Segn	Brunter	
Joseph Braw	Byueta	
Droy Mr	19	



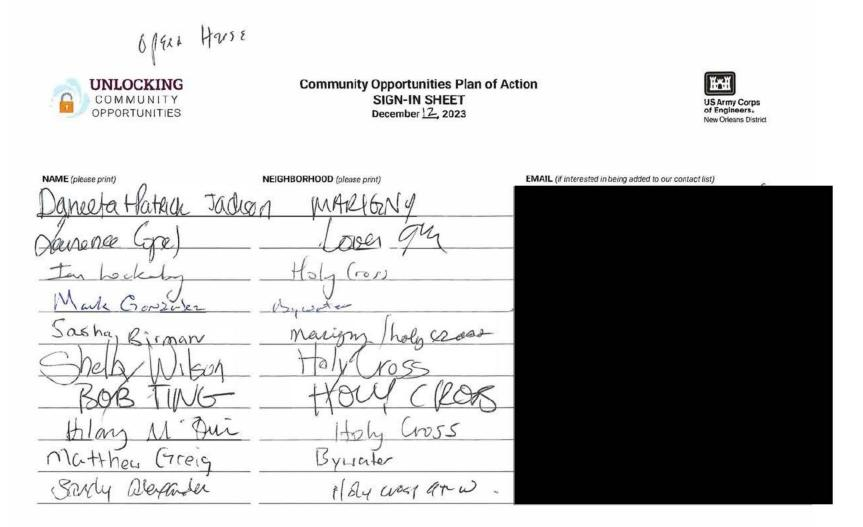


I

COMMUNITY OPPORTUNITIES	Community Opportunities Plan o SIGN-IN SHEET December <u>1</u> 2, 2023	of Action
NAME (please print)	NEIGHBORHOOD (please print)	EMAIL (if interested in being added to our contact list)
ClamPotter	Holy Cross	
Gisele K. LeBeauf	Holy Cross	
Trylor wells	ST Roch	
Calvin A. Lope's	Enda (i vic	
Gundhia hemstchandira	ne thoughous	
Lindsay Edwards	Bywater/Laver9	
Kellie Freher	bywate R	
bee Walker	Holy Cross	
RHONDAGAdley	Dywater	
Rollin Blacke	Flolly cass	













Community Opportunities Plan of Action SIGN-IN SHEET December <u>12</u>, 2023

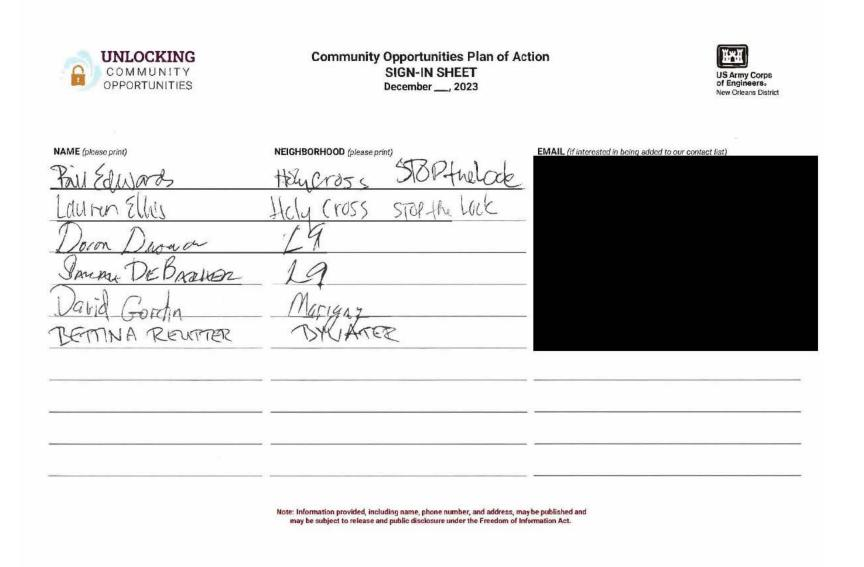
Oper House



NAME (please print)	NEIGHBORHOOD (please print)	EMAIL (if interested in being added to our contact list)
Sisan Atlen	Hay Gross	
Lavea Koch	Bywater	_ ·
Lyle Respense	Byane	·
MARK BRINK	HOLT CROFF	
STEPHEN NUTING	BYWATER	
DANHARPIS & DIANE KEA	SE MARIGNY	
Gary Gerdes	Bywarton	
Chary Nicks	Lower 9	
GARIN GR, FF.N	2725 DAUPHINE	
Shawen Haypers	2526-N- Harris St.	

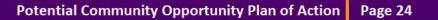
























Community Opportunities Plan of Action SIGN-IN SHEET December <u>13</u>, 2023

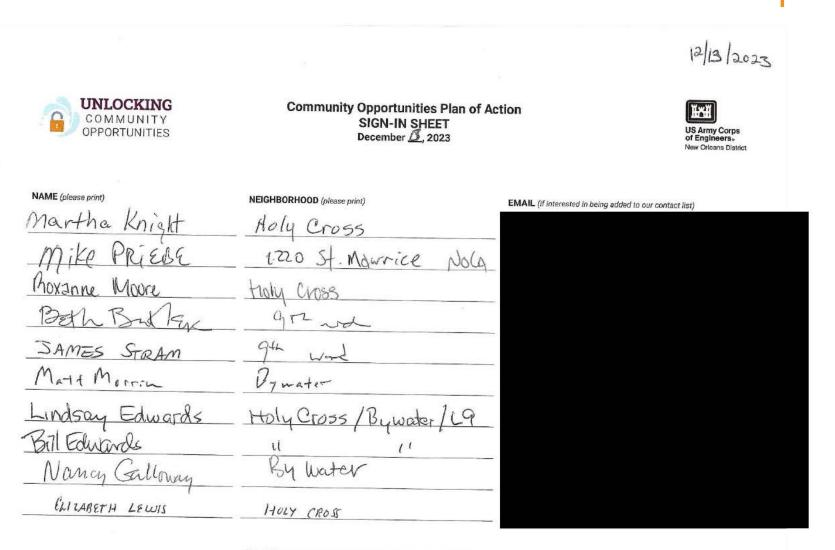


NAME (please print) NEIGHBORHOOD (please print) ower nine Dolla INN -Hous lama CRUSS alhen L'own MSS Upper ofthe ward Valentina Luccardi -SO S GROUP CARROLL D ENRY MERAUX LA Johannah White 1088



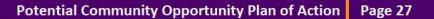


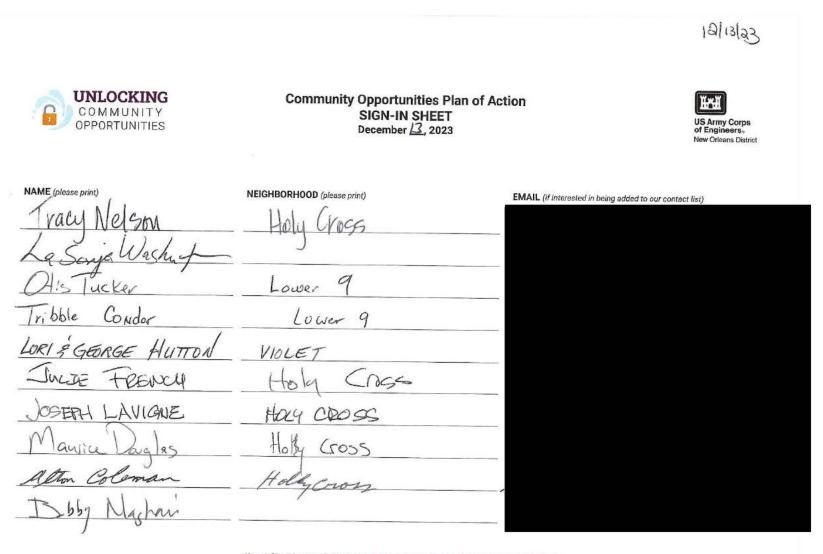






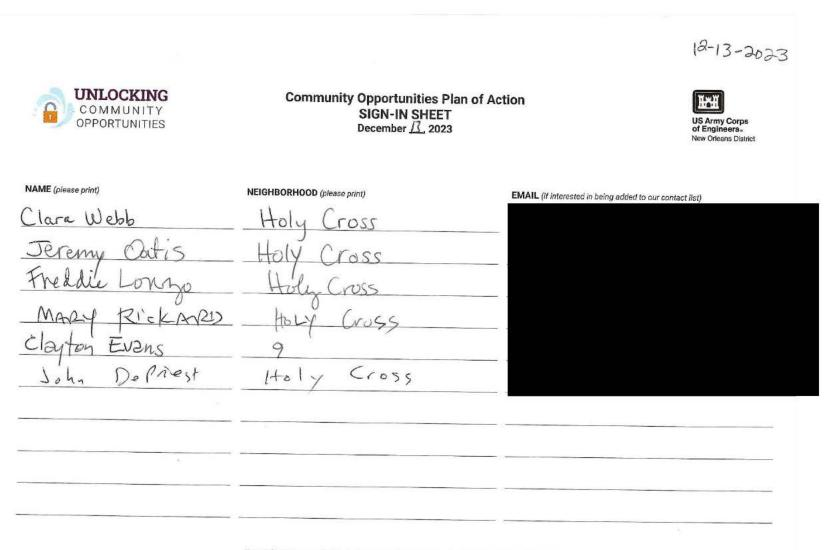














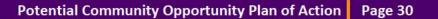


I

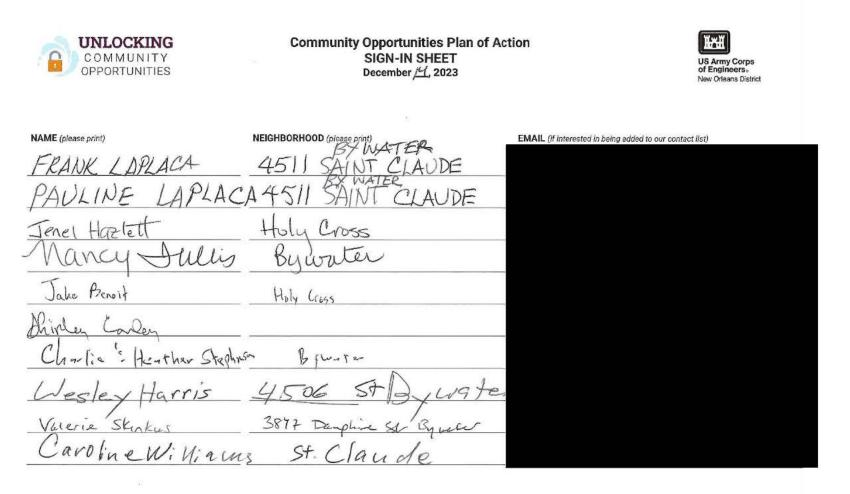
COMMUNITY OPPORTUNITIES	Community Opportunities Plan of Ad SIGN-IN SHEET December <u>4</u> , 2023	Ction US Army Corps of Engineers. New Orleans District
NAME (please print)	NEIGHBORHOOD (please print)	EMAIL (if interested in being added to our contact list)
Lynne (etcg/fe	By water.	
DAVID MARTIN	Bywater	
Lucinde BROUSSARd	Both	
Kathlen Pathe	Centilly	
N. Eleznor GRAHAM	BYWATER	
Shannon Lower	Bywater	
Suc Mobley	se Claude	• •
Penelope ULahman	Lynater-	





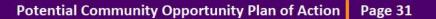


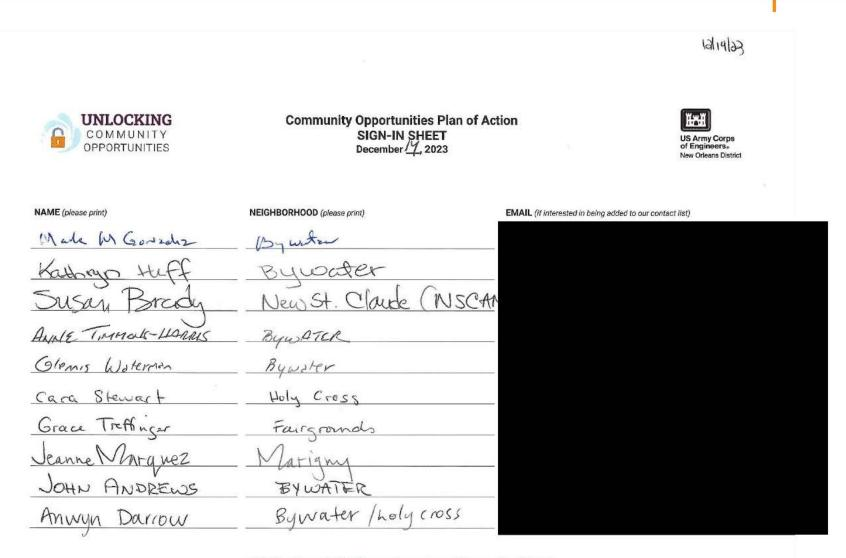






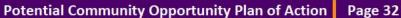




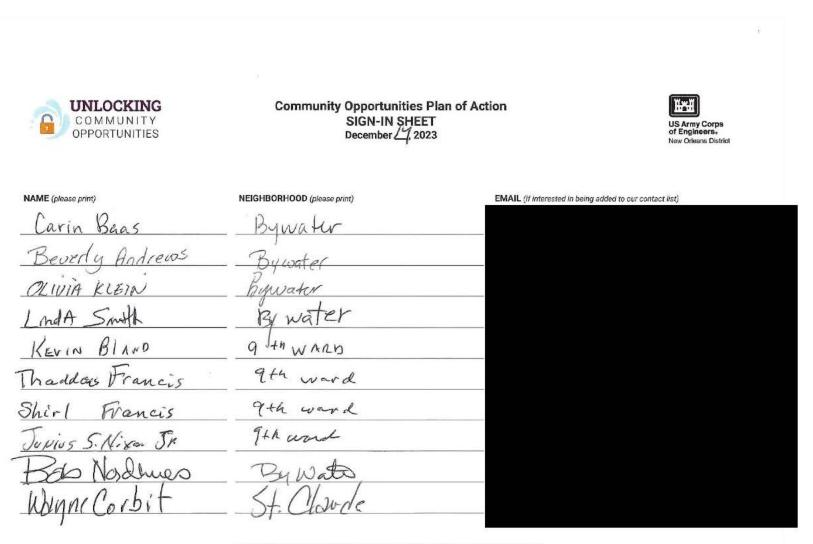














Echile





Community Opportunities Plan of Action SIGN-IN SHEET December 4, 2023



NAME (please print)	NEIGHBORHOOD (please print)	EMAIL (if interested in being added to our contact list)
Jan Rosenberg	SaintClaude	
Russell J. Sparrow Jr	stcloude Ave	
Lorethawoods	st Claude avea	
Joy Ettling	N. Renepart	
JEPU LANNAN	Burghindy	
Lauren Morn	Bywater)	
MAXWELL GHEDULLO	BywATER	
Denise Turbuta	- Dy water	
Stoplton MAY	By wAter	
BETTINA RELITER	· · · · · · · · · · · · · · · · · · ·	

Note: Information provided, including name, phone number, and address, may be published and may be subject to release and public disclosure under the Freedom of Information Act.





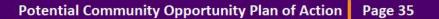
5014 193


I

COMMUNITY OPPORTUNITIES	Community Opportunities Plan of Ac SIGN-IN SHEET December 4, 2023	tion US Army Corps of Engineers, New Orleans District
NAME (please print)	NEIGHBORHOOD (please print)	EMAIL (if interested in being added to our contect list)
MARGIE PEREZ	UPPER 9th WARD	
Lindsay Edwards	bywater/L9/HolyCross	
Marie Broyssand Nutter	upper 9th Ward	
BECCADUGGAN	BYWARCZ	
Evan Oberl-	Bywater	
Pite Murphy	By wrte	
Bill Edwards	19- Holy Cross Bywath	
Linpo Bothwell. Mugh		
Andrew Stephens	Bywater	
Jorathan Harrison	Holy (Loss	













Appendix E: Phase 2 Feedback

Formal In-person Comments

December 11, 2023

	he Community Opportunities Plan of Action Comment Sheet
	December _, 2023
NAME:	Ebony Baker First Name Last Name
ORGANIZATION:	
ADDRESS:	
	Street/Route City State Zip Code
NEIGHBORHOOD:	🔲 Bywater 🔲 Holy Cross 🖾 Lower Ninth Ward 🔲 St. Claude
	Neighborhood if not listed:
PHONE NUMBER:	
EMAIL ADDRESS:	
	Disease should have if you wish to reactive preject undated via small
	Please check box if you wish to receive project updates via email
What are Three Prio	rities for Improvements Needed In Your Neighborhood?
1 2	rities for Improvements Needed In Your Neighborhood?
1 2	rities for Improvements Needed In Your Neighborhood?
1 2 3 Additional Commen	rities for Improvements Needed In Your Neighborhood?
1 2 3 Additional Commen	ts (6 agains this project. Once again the
1 2 3 Additional Commen 1009 45 gwenn	ts (a against this project. Once again the ent target a higher tic Black can
1 2 3 Additional Commen 1009 45 gwenn	ts (6 agains this project. Once again the
1 2 3 Additional Commen 1009 1009	ts (a agains this project. Once again the ent target a higher tic Black can





Appendix E Page E-2

I live in this communit ANNO in Ins communit C 19101 COMMUNA NO 10 m agna TT, 1 **H**rii Note: Information provided, including name, phone number, and address, may be published and may be subject to release and public disclosure under the Freedom of Information Act. US Army Corps of Engineers. New Orleans District





Appendix E Page E-3

41	COMMUNITY OPPORTUNITIES
Т	he Community Opportunities Plan of Action Comment Sheet December _, 2023
NAME:	Mark Goodalez First Name Last Name
ORGANIZATION:	Neighbours First for My water
ADDRESS:	
NEIGHBORHOOD:	Bywater Holy Cross Lower Ninth Ward St. Claude
	Neighborhood if not listed: Neighborhood if not listed:
PHONE NUMBER:	
EMAIL ADDRESS:	Please check box if you wish to me if ()
W	Please check box if you wish to receive project updates via email 🛛
1. Moo	ties for Improvements Needed In Your Neighborhood?
2. Due	vent St Claude Grides Heless
3. <u>AU</u>	ties for Improvements Needed In Your Neighborhood? - the train crossing of verit Sit Claude bridge thelays w / Aurorge for energovery crossing of the St-Claud thridge



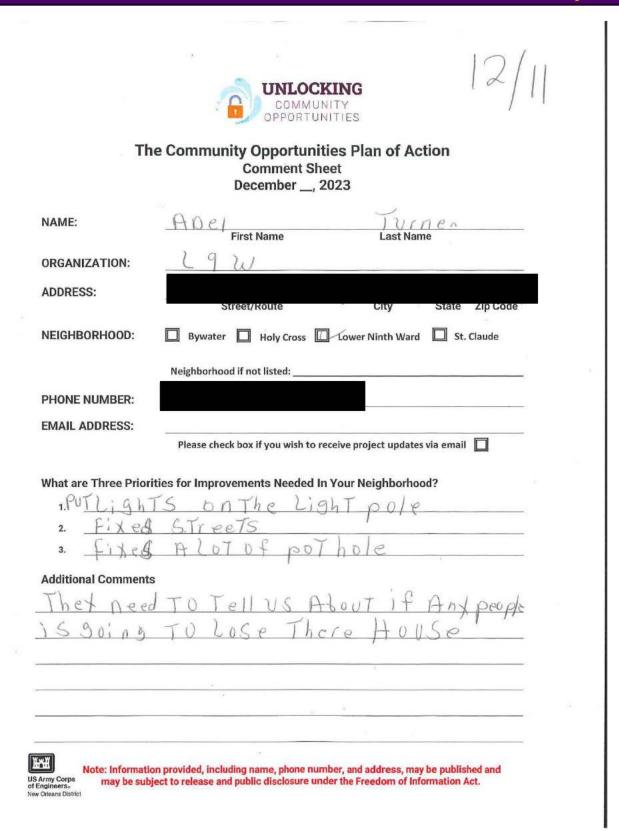


		Appendix E	Page E-4
			1
		2/11	
The	Community Opportunities Plan of Action Comment Sheet December, 2023		
NAME:	RJBOG WACKON		
ORGANIZATION:			
ADDRESS:	^t Street/Route City State Zi	p Code	
NEIGHBORHOOD:	Bywater Holy Cross Lower Ninth Ward St. Clau	ude	
PHONE NUMBER: EMAIL ADDRESS:	Neighborhood if not listed:]	81
1. FENOR T	ies for Improvements Needed In Your Neighborhood? DISRUTTURS of TRANSIC OVER CANAL RE BUSINES POLKE PREPARE		
Additional Comments TAIS MAS & NISA	ADMUTTING GUET. I CRAEGTER TO HOUR WILL		
this works to	Manand, that Long it will falle, and all pre		
Warsequences. And		st-	
MANT THIS AT ALL	ι!		
Additional Comments TAIS MAS & NISH TAIS NOBERS 50 CURSEQUENCES. AND A VALUE FONTAN MATTAIS ATAL	×		

US Army Corps of Engineers. New Orleans District



Appendix E Page E-5







	OPPORTUNITIES
Tł	e Community Opportunities Plan of Action Comment Sheet December, 2023
NAME:	CORDISS SANDERS First Name Last Name
RGANIZATION:	SANDERS L9W
ADDRESS:	Street/Route City State Zip Code
EIGHBORHOOD:	🔲 Bywater 🔲 Holy Cross 💹 Lower Ninth Ward 🔲 St. Claude
	Neighborhood if not listed:
PHONE NUMBER:	
EMAIL ADDRESS:	Please check box if you wish to receive project updates via email
1. <u>O</u> 2. <u>E</u> 3. <u>B</u>	ities for Improvements Needed In Your Neighborhood? pen The Florida Bridge lork on the Street/ Dity Lights us for in The Mithward
Additional Comment	S
	÷





Th	e Community Opportunities Plan of Action
	Comment Sheet December, 2023
NAME:	Livid thates
RGANIZATION:	Citizen (CONCERN)
DDRESS:	Street/Route City State Zip Coue
NEIGHBORHOOD:	🔲 Bywater 🔲 Holy Cross 💹 Lower Ninth Ward 🔲 St. Claude
	Neighborhood if not listed:
PHONE NUMBER:	
EMAIL ADDRESS:	
	Please check box if you wish to receive project updates via email 🔲
What are Three Priori	ties for Improvements Needed In Your Neighborhood?
1. ALL	alice
2. 10	1 DO CONTE ON THE
3. Mare	TRUTTCMONITOMNE
Additional Comments	
et hat ubu	12 happen it anajor Surrigore Came
through her	e uses constructings taking place
V	J (,





2	UNLOCKING
	COMMUNITY OPPORTUNITIES

The Community Opportunities Plan of Action Comment Sheet December 2023

NAME:	First Name	Last Name
ORGANIZATION:		
ADDRESS:	Street/Route	City State Zip Code
NEIGHBORHOOD:	S. 7	Lower Ninth Ward D St. Claude
	Neighborhood if not listed:	
PHONE NUMBER:		
EMAIL ADDRESS:		

 14		

Additional Comments

provide Comments. espocially Northwe lease Not in Support Comments e comments this project with of otherwise you will not represent the Reports asy voices will not Not tornet do patriput -2 hes 40R allawin conversity to pes of

US Army Corps of Engineers. New Orleans District

Note: Information provided, including name, phone number, and address, may be published and may be subject to release and public disclosure under the Freedom of Information Act.





	he Community Opportunities Plan of Action Comment Sheet
NAME:	December_, 2023 Andrea Sanchez-Reese First Name Last Name
ORGANIZATION:	
ADDRESS:	
	Street/Route City State Zip Code
NEIGHBORHOOD:	Bywater Holy Cross Lower Ninth Ward St. Claude
	Neighborhood if not listed:
PHONE NUMBER:	
EMAIL ADDRESS:	
	Please check box if you wish to receive project updates via email
What are Three Prior 1. <u>Eench</u> 2. <u>Picn</u> 3 Additional Comment	ities for Improvements Needed In Your Neighborhood? Ance the lever for Deautification is area, walking path on lever
	<i>x</i>





11	he Community Opportunities Plan of Action Comment Sheet
	December, 2023
AME:	LOVE RUCKMAN
AWE.	First Name Last Name
RGANIZATION:	
DDRESS:	
DDREGG.	Street/Route City State Zip Code
EIGHBORHOOD:	🔲 Bywater 🗹 Holy Cross 🔲 Lower Ninth Ward 🔲 St. Claude
	Neighborhood if not listed:
HONE NUMBER:	
MAIL ADDRESS:	
WAIL ADDRESS.	Please check box if you wish to receive project updates via email
	rities for Improvements Needed In Your Neighborhood?
	.4
ditional Comment	IS
WE LIVE DOW	IN HERE, WE SEE THAT THERE IS NOWHERE NEAR
ENOUGH TRAF	FIC IN THE INDUSTRIAL CANAL TO JUSTIFY THE
CONCEPTION	OF A NEW LOCK, THIS IS A PERFECT EXAM PLE
UNSTRUCTION	
THE	OR INDUSTRIAL COMPLEX.





		I
		ſ
The	e Community Opportunities Plan of Action Comment Sheet December <u></u> , 2023	
NAME:	NICOILE Pasache First Name Last Name	
ORGANIZATION:	Holy Cross Neighbortood Association	
ADDRESS:	Street/Route City State Zip Code	
NEIGHBORHOOD:	Bywater Holy Cross Lower Ninth Ward St. Claude	
	Neighborhood if not listed:	
PHONE NUMBER:		
EMAIL ADDRESS:		
	Please check box if you wish to receive project updates via email 🔲	
	ties for Improvements Needed In Your Neighborhood? Nesses (Leads to more jabs, more services, etc.)	×.
Additional Comments		
O WILL IT SHE U	p toxic waste in the grand?	
MORN MILL	affect oue water? (3) Noise periorition?-	
what about the	Ten years of construction!	
(3 doade 1 Diont St	ee any a comparise imparts Awknowledged	reserved
() I POSTER Was	4 years ald - NOT UP TO DATE	
Note: Information	n provided, including name, phone number, and address, may be published and splid ect to release and public disclosure under the Freedom of Information Act.	





	UNLOCKING COMMUNITY OPPORTUNITIES
Th	e Community Opportunities Plan of Action Comment Sheet December, 2023
NAME:	Gale M. Gettridge Branon First Name Last Name
ORGANIZATION:	Home OWNER
ADDRESS:	Street/Route City State Zip Code
NEIGHBORHOOD:	Bywater 🔲 Holy Cross 🖬 Lower Ninth Ward 🔲 St. Claude
	Neighborhood if not listed:
PHONE NUMBER:	
EMAIL ADDRESS:	
	Please check box if you wish to receive project updates via email
	ties for Improvements Needed In Your Neighborhood?
1. Rebui	12 (2) Elementary schools
2. Will-	Id (2) Elementary schools the community have imput in the pla
3	
Additional Comments	
1) Have a .	meeting + Notify the entire
Lower 9th	WARd Vig email, ViA WBOK
IN PERSON	WARd Vig email, ViA WBok meeting that will in Form sers + Business owners in ser (g) AROM (EntinE)
home own	sers + Business owners in
This Low	er (9) AROM (ENTIRE)
Note: Informati	on provided, including name, phone number, and address, may be published and
	ject to release and public disclosure under the Freedom of Information Act.
A STATE OF ST	







The Community Opportunities Plan of Action Comment Sheet December __, 2023

	NAME:	UEN GA First Name	MWEND Last Nam	D
	ORGANIZATION:			
	ADDRESS:	Street/Route	City	State Zip Code
	NEIGHBORHOOD:	Bywater 🕅 Holy Cros	s 🔯 Lower Ninth Ward	St. Claude
		Neighborhood if not listed:		
	PHONE NUMBER:			
	EMAIL ADDRESS:			
		Please check box if you wish	to receive project updates	via email 🔲
		ies for Improvements Need no iniprovements the tion of this project		the destruction
	Additional Comments	^		
	_Please do Not n	nore torward with a		le. My Dypold
	putter lives on		is from the canal	. This project
	in may cause her	10	the And the disru	1. 01
	traffic disruption	s, noise, environme	1.0	alving of homis,
	WE DO NOT WAN	IT THE LOCK AT AL	la la	
0	Note: Information S Army Corps Engineerse we Origans District	n provided, including name, phone act to release and public disclosur	e number, and address, may re under the Freedom of Info	be published and prmation Act.





VINLOCKING COMMUNITY OPPORTUNITIES The Community Opportunities Plan of Action Comment Sheet December _, 2023 NAME: Scott Mame: Scott First Name Last Name ORGANIZATION: ADDRESS: Street/Route City State Street/Route LighBORHOOD: Image: Image:
Comment Sheet December _, 2023 NAME: Geoth Moersen First Name Last Name ORGANIZATION: Resident of the lower two or two
ORGANIZATION: Resident of the lower tword ADDRESS: Street/Route City ' State Zip Code
ADDRESS: Street/Route City / State Zip Code
Street/Route City / State Zip Code
NEIGHBORHOOD: Department Bywater Holy Cross Cover Ninth Ward St. Claude
Neighborhood if not listed:
PHONE NUMBER:
EMAIL ADDRESS: Please check box if you wish to receive project updates via email
What are Three Priorities for Improvements Needed In Your Neighborhood?
2. reconnect the lower and upper night wa
3. to create economic opportunity.
Additional Comments
Ask yourself, or don't, would
you I move yourself and your
if Jyou knew this project
Was going forward;
Note: Information provided, including name, phone number, and address, may be published and
Army Corps ingineers. Oneana District may be subject to release and public disclosure under the Freedom of Information Act.





	e Community Opportunities Plan of Action Comment Sheet December, 2023
AME:	Bill Edwards
RGANIZATION:	First Name Last Name
DRESS:	Street/Route City State Zip Code
GHBORHOOD:	Bywater Holy Cross Lower Ninth Ward St. Claude
1.	Neighborhood if not listed: Please check box if you wish to receive project updates via email Ities for Improvements Needed In Your Neighborhood? D D D D D D D D D D D D D D D D D D
3 ditional Comments 1052e falle City bolk construct	for piver noving to be into the N property Calues due to extensive ion period, Act history of alplanued





-

12/11
The Community Opportunities Plan of Action Comment Sheet December, 2023
NAME: <u>AMITY Fountain</u> First Name Last Name
ORGANIZATION: <u>Homeowner</u>
ADDRESS: Streét/Route City State Zip Code
NEIGHBORHOOD: 🔲 Bywater 🔲 Holy Cross 🖤 Lower Ninth Ward 💭 St. Claude
Neighborhood if not listed:
PHONE NUMBER:
EMAIL ADDRESS: Please check box if you wish to feceive project updates via email
What are Three Priorities for Improvements Needed In Your Neighborhood?
1. literally any guaranteed improvement
2. a 50 long as adequate supporting
Additional Comments
I wish there had been any confirmed and
Vetted data on how this will "improve"
my a neighborhood Any supporting
data to indicate that My property value
Will not take a bit as a direct regult of
onvo project Noura be greany appredated.
US Army Corps of Engineers- New Otens Delitid





Reads and Reads	
COMMUNITY OPPORTUNITIES	12/11
The Community Opportunities Plan Comment Sheet December, 2023	of Action
NAME: Maggit First Name I	Laist ast Name
ORGANIZATION: Homeowner Business Owne	1
ADDRESS:Street/Route / Ci	ty State Zip Code
NEIGHBORHOOD: 🔲 Bywater 🗹 Holy Cross 🖾 Lower Nin	th Ward 🔲 St. Claude
Neighborhood if not listed:	
PHONE NUMBER:	
EMAIL ADDRESS:	
Please check box if you wish to receive project	updates via email 🛛 🕅
What are Three Priorities for Improvements Needed In Your Neig	A
2. Affendable hersing - invest in the	laing !
2. Attender Newsing - investing 19 3. City influstructure - Fix our Failing	Neighborhood, not the shipping intrastructure before companies early that NO ONE WANTS
a brand new indi	LOWER THAT NO ONE-WANTS
Additional Comments The bridges (St. Claude + Clauburne) are not	
	ras been out for
months I up and all the last	U a la SI Clauda
bridge the pedestrian walkway is a gok	P. and hardly a way
straut lights function, why do yield this	Ik was can make
a whole new bridge that would who	char better
US Army Corps of Engineers. New Orleans District	





the two U hen Aner 10 a SERVE a non nod m ren amore mo mmuhity DUN no COMMONI Ma .M D men Im al 0 This 0 InA 0 info togethe mm 11 C 0 a G nowin 0 VIN O AF MM 0 1A P VIL NO 0 a 0 6T 1EN Mas P 0 POS 10 u PKO 12 SE nas M 17 A m New IA 11 1 4 no 0 0 ho ORDUS 6 10 4 Ince is an NIN Arm 20 H 0 ca D an CA 20



Note: Information provided, including name, phone number, and address, may be published and may be subject to release and public disclosure under the Freedom of Information Act.





	ne Community Opportunities Plan of Action Comment Sheet December _, 2023
IAME:	ALFREDS PAZEZ
RGANIZATION:	First Name Last Name Acty Cuess Noighborhad Assoc.
DDRESS:	Street/Route City State Zip Code
EIGHBORHOOD:	Bywater 🖾 Holy Cross 🔲 Lower Ninth Ward 🔲 St. Claude
	Neighborhood if not listed:
HONE NUMBER:	
MAIL ADDRESS:	Please check box if you wish to receive project updates via email
	ities for Improvements Needed In Your Neighborhood? EDUCTION Mapping by dB - Radius map hs - incorronating Now watcouds - the levices and the bridge Davelopment - attracting businesses & Now pesidents - subsid zing New control of s
1. <u>Noise</u> R 2. <u>Bikepett</u> 3. <u>Economic</u>	EDUCTION Mapping by dB - Radius map hs - incomponating NOW wat lands - the levers and the bridge Davelopment - attracting businesses à NORS pesidents - subsidies new controline
1. <u>Noise</u> R 2. <u>Bikepett</u> 3. <u>Economic</u>	EDUCTION Mapping by dB - Radius map hs - incomponating NOW wat lands - the levers and the bridge Davelopment - attracting businesses à NORS pesidents - subsidies new controline





Th	e Community Opportunities Plan of Action Comment Sheet December _, 2023
NAME:	Aavende Last Name
ORGANIZATION:	baser Hay Goss Atome owner
ADDRESS:	Street/Route City State Zip Code
NEIGHBORHOOD:	Bywater Holy Cross Lower Ninth Ward St. Claude
PHONE NUMBER:	Neighborhood if not listed:
EMAIL ADDRESS:	
	Please check box if you wish to receive project updates via email
What are Three Prior 1. Foy He 2	ities for Improvements Needed In Your Neighborhood? ANMY COSP to stay out of it.
Additional Comments The arms Heir C Commonie The New	top has consistently prains the lack of care go this by and keeps on doing so, leve is dangenas.





	OPPORTUNITIES / 1
Tł	ne Community Opportunities Plan of Action Comment Sheet December, 2023
AME:	First Name Last Name
RGANIZATION:	
DDRESS:	
	Street/Route City State Zip Code
EIGHBORHOOD:	🔲 Bywater 🔲 Holy Cross 🕒 Lower Ninth Ward 🔲 St. Claude
	Neighborhood if not listed:
HONE NUMBER:	
MAIL ADDRESS:	
	Please check box if you wish to receive project updates via email
C 1	ities for Improvements Needed In Your Neighborhood?
1. CLOSE	the bridge and hever open agai
2. 3. What	an insult to the hoidsborkood
2. 3. What	the of our tax dollard
2. 3. What twas diditional Comments	te of our tax dollars,
2. 3. What	te of our tax dollars,
2. 3. What twas diditional Comments	te of our tax dollars,
2. 3. What twas diditional Comments	ry of 1st meeting and list of pants
2. 3. What the was	te of our tax dollars,





The	e Community Opportunities Plan of Action Comment Sheet December _, 2023
NAME:	Brocke Randolph First Name Last Name
ORGANIZATION:	HOWA 498 HA.
ADDRESS:	Street/Route J City State Zip Code
NEIGHBORHOOD:	Bywater Holy Cross Lower Ninth Ward St. Claude
PHONE NUMBER: EMAIL ADDRESS:	Neighborhood if not listed:
What are Three Priorit	ies for Improvements Needed In Your Neighborhood?
1. 2/le	are fine - whit take a
Additional Comments	Duy the Lasurnerous.
rX) P.	ming into neighborhood is bad news
NO 2 Brie NO 2 Brie NO Toxic 1	les up simultaneously is BAD. Toffic for 15 years is not okay
-	

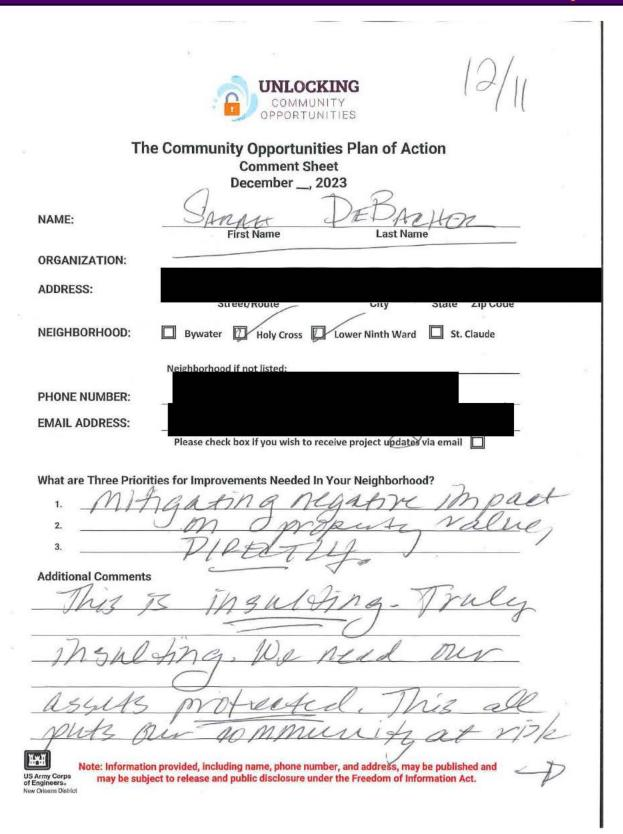




flease stop this, our community does not want this. clearly ording Most the rer 5 Shou re MON ta 0 a D 1 H. Note: Information provided, including name, phone number, and address, may be published and may be subject to release and public disclosure under the Freedom of Information Act. US Army Corps of Engineers. New Orleans District











arks 5 a U 4 as An 14 Sn. 6 9 (The 9 UN 7 9 UC INCo. 5 < 71 25 a 11 1 Note: Information provided, including name, phone number, and address, may be published and may be subject to release and public disclosure under the Freedom of Information Act. Ĩ US Army Corps of Engineers. New Orleans District DAU. TD-





	UNLOCKING COMMUNITY OPPORTUNITIES
Th	e Community Opportunities Plan of Action Comment Sheet December, 2023
NAME:	VANESSA GUERUNGER_ First Name Last Name
ORGANIZATION:	HUNDER NINE NIEGHBORLHOOD ASSOCIATION
ADDRESS:	Street/Route City State Zip Code
NEIGHBORHOOD:	Bywater 🔲 Holy Cross 🔟 Lower Ninth Ward 🔲 St. Claude
	Neighborhood if not listed:
PHONE NUMBER:	
EMAIL ADDRESS:	
	Please check box if you wish to receive project updates via email
	ties for Improvements Needed In Your Neighborhood? N.C. LOCIL EXPANSION
	P NEEDS TO INVEST IN OUR COMMUNITY BELAUSE OF MRT IN LEVEE PAILLIRES IN 29
Additional Comments	
FOR THE CORP .	OF ENGINEERS TO COME TO THIS COMMUNITY
WITH MITICATIO	A MONIES 18 YEARS AFTER KATZINA IS A
STAP IN THE FR	ACE. NOW THE CORP WANTS OUR PERAMISSION
TO FINISH US	OFF AFTER 1411.ING NEPARLY 500 PEOPLE IN
	IGATRINA, THIS COMMENNITY WILL BE FURTHER
	21DUES FROM THE REST OF THE CITY. THIS PROJECT THE LAST WAIL IN OUR CONTINS, WE WILL DIE ON
US Army Corps may be subi	n provided, including name, phone number, and address, may be published and THE
New Orleans District	THES OF COLOR SHOULD NOT HAVE TO WORRY THAT MENT ENTIES VIEW THEM AS WORTHLESS,





December 12, 2023

	COMMUNITY OPPORTUNITIES
TI	ne Community Opportunities Plan of Action
	Comment Sheet December 12, 2023
NAME:	Brendan Turn First Name Last Name
ORGANIZATION:	
ADDRESS:	Street/Route City State Zip Code
NEIGHBORHOOD:	🔲 Bywater 🔯 Holy Cross 🔲 Lower Ninth Ward 🔲 St. Claude
	Neighborhood if not listed:
PHONE NUMBER:	
EMAIL ADDRESS:	Please check box if you wish to receive project updates via email
	rities for Improvements Needed In Your Neighborhood?
2.	
3.	×
Additional Commen	
We how t	want this project.
	alternative route that does not
lse an	Company the
Ise an mpact	The fill the the still
lse an mpart Close budge a	The Canal and keep the St. Clau

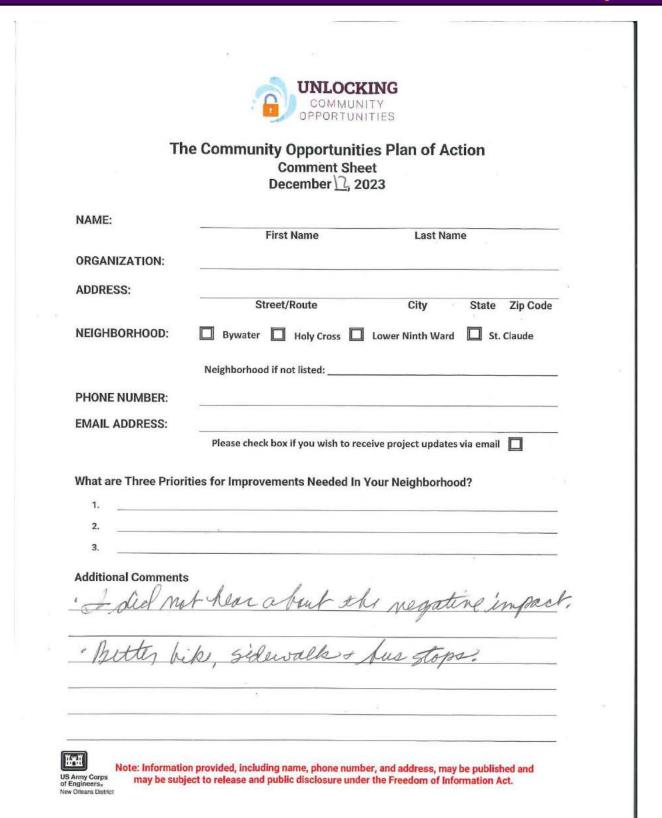




	COMMUNITY OPPORTUNITIES
Ţ	he Community Opportunities Plan of Action Comment Sheet December <u>1</u> ,2023
NAME:	Juliz Jones First Name Last Name
ORGANIZATION:	NeyHors Fut for Bypater
ADDRESS:	Street/Route City State Zip Code
NEIGHBORHOOD:	Bywater 🔲 Holy Cross 🔲 Lower Ninth Ward 🔲 St. Claude
	Neighborhood if not listed:
PHONE NUMBER:	
EMAIL ADDRESS:	Please check box if you wish to receive project updates via email
What are Three Prio 1. Set 2. 3.	rities for Improvements Needed In Your Neighborhood?
Additional Commen	nemed about the lack A detail -
project	now - Plante may be 4 topotant clesplaced
raffic w	ill obrion by le huge problems,











	COMMUNITY OPPORTUNITIES
Tł	he Community Opportunities Plan of Action Comment Sheet December <u>1</u> , 2023
IAME:	MARK MALOUSE First Name Last Name
RGANIZATION:	FMIA
ADDRESS:	Street/Route City State Zip Code
IEIGHBORHOOD:	🔲 Bywater 🔲 Holy Cross 🔲 Lower Ninth Ward 🔲 St. Claude
	Neighborhood if not listed: MARIGMY
HONE NUMBER:	
MAIL ADDRESS:	Please check box if you wish to receive project updates via email
1. HAVTIN 2. RELE	rities for Improvements Needed In Your Neighborhood? NE IHNC LOCK PERLACEMENT PROJECT OCATIME A REPLACEMENT LOCK FUPTHER POWN RIM WE AMP FILLING IN THE EXISTING LOCK.
dditional Comment	ts
	T WANT AM MITIGATION FUNDS. T THIS PROJECT TO GO AWAY.
	ASK ALL POLITICIANS WITH ANY SAY
TO	DEFUM IT.





	UNLOCKING
	COMMUNITY OPPORTUNITIES
Tł	ne Community Opportunities Plan of Action
	Comment Sheet December <u>1</u> , 2023
NAME:	Eve Abrams
ORGANIZATION:	First Name Last Name
ADDRESS:	
APPREOU.	Street/Route City State Zip Code
NEIGHBORHOOD:	Bywater Holy Cross Lower Ninth Ward St. Claude
	Neighborhood if not listed:
PHONE NUMBER:	
EMAIL ADDRESS:	
EMAIL ADDRESS:	Blaces shark hav if you wish to receive project undates via amail
EWAIL ADDRESS:	Please check box if you wish to receive project updates via email
What are Three Prior	
What are Three Prior	
What are Three Prior 1. <u>9/Len 1</u> 2. <u>Manve</u>	rities for Improvements Needed In Your Neighborhood? Afrastructure: bioswalles, rain gardens, etc. for draine plantings: trees, shrups, bird+insect habitat ble streets
What are Three Prior 1. <u>Jilen 11</u> 2. <u>Janve</u> 3. <u>Naviga</u> Additional Comment	rities for Improvements Needed In Your Neighborhood? Afrastructure: bioswalles, rain gardens, etc. for draine plantings: trees, shrups, bird+insect habitat ble streets
What are Three Prior 1. <u>Jilen 11</u> 2. <u>Janve</u> 3. <u>Naviga</u> Additional Comment	rities for Improvements Needed In Your Neighborhood? Mastructure: bioswalles, raingardens, etc. for draine plantings: trees, shrups, bird+insect habitat ble streets
What are Three Prior 1. <u>Jilen 11</u> 2. <u>Janve</u> 3. <u>Naviga</u> Additional Comment	rities for Improvements Needed In Your Neighborhood? Mastructure: bioswalles, raingardens, etc. for draine plantings: trees, shrups, bird+insect habitat ble streets
What are Three Prior 1. <u>Jilen 11</u> 2. <u>Janve</u> 3. <u>Naviga</u> Additional Comment	rities for Improvements Needed In Your Neighborhood? Mastructure: bioswalles, raingardens, etc. for draine plantings: trees, shrups, bird+insect habitat ble streets
What are Three Prior 1. <u>Jilen 11</u> 2. <u>Janve</u> 3. <u>Naviga</u> Additional Comment	rities for Improvements Needed In Your Neighborhood? Mastructure: bioswalles, raingardens, etc. for draine plantings: trees, shrups, bird+insect habitat ble streets





WAS MASSIVE Ve Udi res. no 11 0 2 IA. IA ñ n an 0 P 0 1S Th W N ave U 0 IA Ul 0 OF a P a 6 0 9 in NINO A n a 0



Note: Information provided, including name, phone number, and address, may be published and may be subject to release and public disclosure under the Freedom of Information Act.





December 13, 2023

	e Community Opportuniti Comment She	et	
	December <u>1</u> 3, 20		
NAME:	Dan Sasha First Name	Last Name	
ORGANIZATION:	, not realize		
ADDRESS:			
	Street/Route	City State	Zip Code
NEIGHBORHOOD:	Bywater 🖸 Holy Cross 🔲	Lower Ninth Ward 🔲 St.	Claude
	Neighborhood if not listed:		
PHONE NUMBER:			
EMAIL ADDRESS:			
	Please check box if you wish to re-	ceive project updates via email	
What are Three Prior	ities for Improvements Needed In		
1. NOT	Expanding The lock &	potecting the St	Claude Bridge 25
2. BPat	ected Bike lanes a	KSt Claude to	sidge landmark
Additional Comment	Crescent Park & H.C	. levee	
	parks in H.C Bay	the Ball Field	& HC lots
from	n the developers & r	make them into y	parks &
		gan	lans
r OI	int trees 1		
5. 16			





	COMMUNITY OPPORTUNITIES		
The Community Opportunities Plan of Action Comment Sheet			
NAME:	December <u>13</u> , 2023 Cynthia Guillemet Fiyst Name Last Name		
ORGANIZATION:	19 Neighborhood Association		
ADDRESS:	Street/Route City State Zip Code		
NEIGHBORHOOD:	Bywater 🔲 Holy Cross 🖾 Lower Ninth Ward 🔲 St. Claude		
	Neighborhood if not listed:		
PHONE NUMBER:			
EMAIL ADDRESS:	Please check box if you wish to receive project updates via email [
what are three Priori 1. We heel 2. Drug 5 3. Credit	ties for Improvements Needed In Your Neighborhood? A top, hotch grocery store fore that accomposites tharmacyd non ofer tore for		
Additional Comments	1- I I T Grugs		
How hours	pring back to out community nomeownership and businesses. Deale to gendout money		
hour ne Develop,	ment - Economic		
	n provided, including name, phone number, and address, may be published and ect to release and public disclosure under the Freedom of Information Act.		

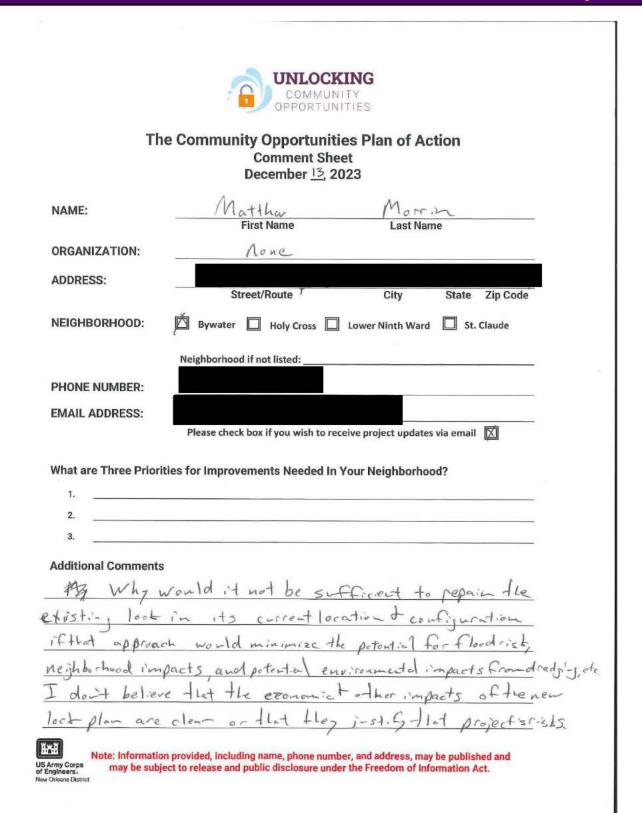




The Community Opportunities Plan of Action Comment Sheet		
	December <u>13</u> , 2023	
NAME:	MANCI MOVIUE First Name Last Name	
ORGANIZATION:	HOLY CROSS NEIGHBORHOOD	
ADDRESS:		
NEIGHBORHOOD:	Bywater 🗹 Holy Cross 🗋 Lower Ninth Ward 🔲 St. Claude	
	Neighborhood if not listed:	
PHONE NUMBER:		
EMAIL ADDRESS:		
	Please check box if you wish to receive project updates via email	
What are Three Prio	rities for Improvements Needed In Your Neighborhood?	
1	NONE ON THE RIVER	
2.	ALTE BETTE STREETS	
3	MORE TREES	
Additional Comment	It and and	
easi	er for our neighborhood	
0.001	or so our magresor mora	
	4	











-	OPPORTUNITIES
1	The Community Opportunities Plan of Action Comment Sheet December <u>1≷</u> , 2023
NAME:	Tribble Condor First Name Last Name
ORGANIZATION:	2
ADDRESS:	
NEIGHBORHOOD:	Bywater Holy Cross 🛛 Lower Ninth Ward 🗍 St. Claude
	Neighborhood if not listed:
PHONE NUMBER:	
EMAIL ADDRESS:	Please check box if you wish to receive project updates via email
1. Walking 2. the en 3. Parks	also for Kids that are autistic/ dog parks,
	*





Th	e Community Opportunities Plan of Action Comment Sheet
	December <u>(3</u> , 2023
NAME:	Mauria Desalas First Name Last Name
ORGANIZATION:	
ADDRESS:	Street/Route City State Zip Code
NEIGHBORHOOD:	Bywater Holy Cross Lower Ninth Ward St. Claude
	Neighborhood if not listed:
PHONE NUMBER:	
EMAIL ADDRESS:	
	Please check box if you wish to receive project updates via email
What are Three Prior	ities for Improvements Needed In Your Neighborhood?
01	which on levee
2. Trees	
3. <u>Cleant</u>	tegal dumping / nails in the streets
Additional Comments	s





The Community Opportunities Plan of Action Comment Sheet December <u>13</u> , 2023				
NAME:	Roxanne Mouve First Name Last Name			
ORGANIZATION:	Ailia			
ADDRESS:				
NEIGHBORHOOD:	Street/Route City State Zip Code			
	Neighborhood if not listed:			
PHONE NUMBER:				
EMAIL ADDRESS:				
	Please check box if you wish to receive project updates via email 🛛			
6	ies for Improvements Needed In Your Neighborhood?			
1. <u>Plant tr</u>	to help streets clean Education @ schools, etc.)			
2. MOGISM 3. Covered				
Additional Comments				
	staing the St. Claude bridge. I particularly			
- 44	placing the St. Claude bridge. I particularly uping the bridge open during construction			
's building	the new one to include a safe			
bille path	i pedestrian sidewalk. MISO, if you			
could cleark	1 post the curfew for opening the			
bridge that	would be super helpful. Thank you!			
Note: Information	provided, including name, phone number, and address, may be published and			
US Army Corps of Engineers. New Orleans District	ect to release and public disclosure under the Freedom of Information Act.			





	<i>r</i> ~		
		41TY	
The	Community Opportunit Comment She December <u>13</u> , 2	eet	
NAME:	M;Ke First Name	PRIEBE Last Name	
ORGANIZATION:	SelF		/
ADDRESS:			
NEIGHBORHOOD:	Bywater 🔲 Holy Cross	Lower Ninth Ward 🔲 St. Claude	
	Neighborhood if not listed:		-
PHONE NUMBER:			
EMAIL ADDRESS:			
	Please check box if you wish to re	eceive project updates via email 🛛 📋	
What are Three Prioritio 1. <u>focice</u> 2. <u>urba</u> 3. <u>shof</u>	es for Improvements Needed Ir SW3SAFON SGADEN &	n Your Neighborhood? PATES	
Additional Comments	More Small	CBIZ-Food	Storges
	3		
		×	÷
Note: Information IS Army Corps of Engineerse ew Orieans District	provided, including name, phone nun t to release and public disclosure un	nber, and address, may be published and der the Freedom of Information Act.	







The Community Opportunities Plan of Action Comment Sheet December 13, 2023

	December 12, 2025	
NAME:	FREDDIE LONZO First Name Last Name	
ORGANIZATION:	Holy CRUSS Neighborhood Ass	-aC
ADDRESS:	Street/Route // City State Zip Code	ř
NEIGHBORHOOD: Dywa	ater 🖸 Holy Cross 🔲 Lower Ninth Ward 🔲 St. Claude	
Neighbor	hood if not listed:	
PHONE NUMBER:		
EMAIL ADDRESS:		
Please	chéck box if you wish to receive project updates via email 🔲	
What are Three Priorities for Imp	provements Needed In Your Neighborhood?	
1. <u>MO</u>	Widening of the levy	illip
2. Dr. a 3. Dase	the neighborhood "as is	
Additional Comments	N N	
Amore	e trees and less	
blight a	and pot holes	
0	/	
	-	
		÷
	×	
Note: Information provided, in	ncluding name, phone number, and address, may be published and	
US Army Corps of Engineers. New Orleans District	e and public disclosure under the Freedom of Information Act.	





<i>t</i> =
The Community Opportunities Plan of Action Comment Sheet December <u>양</u> , 2023
NAME: DAM Edwards First Name Last Name
ORGANIZATION: How Cross NA, HA LA Neighborhood tesc
ADDRESS: Street/Route U City State Zip Code
NEIGHBORHOOD: p D Bywater D Holy Cross D Lower Ninth Ward D St. Claude
PHONE NUMBER:
EMAIL ADDRESS:
Please check box if you wish to receive project updates via email
What are Three Priorities for Improvements Needed In Your Neighborhood?
2. First fime home Buyer program & Funding
2. First time home Buyer program & Snuling
3.
Additional Comments
This project is upt another example of Envoundal
Kausim, The metigation ideas presented
are notly already in progress. The comp was
responsible to the proving built levels, ruly
failed during Kathia & now the corp wante to
decimal file neighbor hood even more -
Note: Information provided, including name, phone number, and address, may be published and us any Corps may be subject to release and public disclosure under the Freedom of Information Act.
New Orleans District Wleded. I Was to ld by a large Reyproperties w





S most he hat Alip tworghthe MNG Nona epine Ca. olum 4 NODS A nui C bon in intermation NE?" BE BUSTRIA E N MAT MABL 21 11 N Cars AR wove toward MC a N and in aur Mai ate availabl we und de a Th me 0 M Trel lath COOR Muall WRONG 50 My Word 0 MM m

Deignber Maan wels agais hood ß it Mend and 0 mer DA. in being d lett ð 11 00 0 Nave L 9 Mars Ma UN NI U LAN

close 40 leci TUR ne V or hoor N 0 C 0 and would 0 Ul N10. 6 M N ll bu Word NO



Note: Information provided, including name, phone number, and address, may be published and may be subject to release and public disclosure under the Freedom of Information Act.





The	e Community Opportunities Plan of Action Comment Sheet December <u>13</u> , 2023
NAME:	Valentina Wccardi First Name Last Name
ORGANIZATION: ADDRESS:	Street/Route City State Zip Code
NEIGHBORHOOD:	Bywater Holy Cross Lower Ninth Ward St. Claude
PHONE NUMBER: EMAIL ADDRESS:	Please check box if you wish to receive project updates via email
EMAIL ADDRESS: What are Three Priori 1. <u>Better</u> 2. (ommuni	ities for Improvements Needed In Your Neighborhood?





construction etc 2 Vibratians Our MOSSI Care Insurance appert X-e e a as increasingly how Can ALG DDE Sell pre -2 home Val C ta 1+5 MI ure Th How does the R residents (onstriction impact 0 ability evacuat from to num can 0 (annunit ¢ The has Spoker against d ARONS S 01 mani P 290 19 ase a C 0 22 Projec **Б**тй Note: Information provided, including name, phone number, and address, may be published and may be subject to release and public disclosure under the Freedom of Information Act. US Army Corps of Engineers New Orleans District





т	ne Community Opportunities	Plan of Action
	Comment Sheet December <u>15</u> , 2023	
NAME:	CAMERON First Name	Odtis Last Name
ORGANIZATION:	-	
ADDRESS:		City State Zip Code
NEIGHBORHOOD:	Bywater 🛛 Holy Cross 🗌 Log	wer Ninth Ward 🔲 St. Claude
÷	Neighborhood if not listed:	
HONE NUMBER:		
HONE NUMBER.		
EMAIL ADDRESS:	Please check box if you wish to receive	e project updates via email 🔲
EMAIL ADDRESS: What are Three Prio	rities for Improvements Needed In You ChOMCS. Chpdd.	r Neighborhood?
EMAIL ADDRESS: What are Three Prio 1. MOR 2. $Splas$ 3. $pool$	rities for Improvements Needed In You ChOMCS. Chpdd.	r Neighborhood?
EMAIL ADDRESS: What are Three Prio 1. MOR 2. $Splas$ 3. $pool$	rities for Improvements Needed In You ChOMCS. Chpdd.	r Neighborhood?
EMAIL ADDRESS: What are Three Prio 1. MOR 2. $Splas$ 3. $pool$	rities for Improvements Needed In You ChOMCS. Chpdd.	r Neighborhood?
EMAIL ADDRESS: What are Three Prio 1. MOR 2. $Splas$ 3. $pool$	rities for Improvements Needed In You ChOMCS. Chpdd.	r Neighborhood?

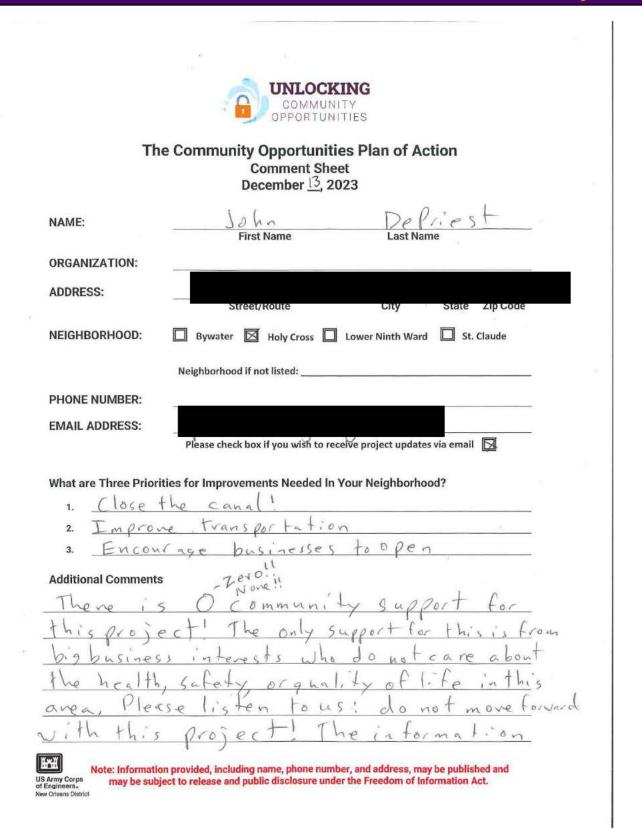




76.	OPPORTUN		tion
Ine	e Community Opportuniti Comment She December <u>اگ</u> , 2	eet	uon
NAME:	Jeremy First Name	Oatis Last Nam	e
ORGANIZATION:			
ADDRESS:	- Street/Route	City	State Zip Code
NEIGHBORHOOD:	Bywater 🕱 Holy Cross 🗌	Lower Ninth Ward	St. Claude
ball	Neighborhood if not listed:		
PHONE NUMBER:			
EMAIL ADDRESS:			
	Please check box if you wish to re	celve project updates	via email 🔟
1. Better 2. Get r 3. More	ies for Improvements Needed In Roads id of blighted p green space	coperties 4	
	the and a	HCL 0	nd knop
Additional Comments	unity in mind.		ne reep
Kepp up	unity in mind.		
Kep up	unity in mind.		











C 9 ing P C Ô P 5 C 0 are m 0 May 20 a 0 t 1 to on e ha ai ne P 0 n 01 1 e no no an P ho D 0 -0 0 1. 1 hood ł tuni ran ta 5 101 8 0005 1 ð 4 n 0 C C a i. A 0 0 onn C a man m e, 1.00 aga P 0 M an a 0 5 5 0 governme 8u he 25 ano 0 e P Ou. Ø 00 C a 9 G ne 0 S Ch a 0 Q CONOM 16 e C A 20 in 0 00 hbl t h, in イ SPare 20 5 0 C 9 5 0 and 0 an 0 5 0 ò 0 la se 0 C + 0 6 nega a U S H-H Note: Information provided, including name, phone number, and address, may be published and may be subject to release and public disclosure under the Freedom of Information Act. US Army Corps of Engineers. New Orleans District





	The Community Opportunities Plan of Action Comment Sheet December <u>3</u> , 2023
	NAME: LORI HUTTON First Name Last Name
	ORGANIZATION: NONE
	ADDRESS:
	NEIGHBORHOOD: Bywater Holy Cross Lower Ninth Ward St. Claude
	Neighborhood if not listed: <u>St. Bernard</u>
	PHONE NUMBER:
	EMAIL ADDRESS:
	What are Three Priorities for Improvements Needed In Your Neighborhood?
	1. Traffic/ Parking
	2. <u>Sustainability</u> 3. <u>Economic Opportunities</u>
	3. <u>Economic Opportanities</u>
	Additional Comments
0	Parking Plan for Construction Worker Parking Areas during Various stages to avoid on-street over crowding
	stages to avoid on-street over crowding
0	Install Elee. Veh. Level 3 charging stations for economic benefite visitors
(3)	Install EV level 2 slow chargers at parking lots for walking/biking paths
(a)	Business Opportunity ; Kayak tours of finished lock
US	Note: Information provided, including name, phone number, and address, may be published and may be subject to release and public disclosure under the Freedom of Information Act.





	Open of Action
Th	e Community Opportunities Plan of Action Comment Sheet
	December <u>3</u> , 2023
IAME:	Vanence oper First Name Last Name
ORGANIZATION:	Ship the Lock
ADDRESS:	Street/Route City State Zip Code
NEIGHBORHOOD:	Bywater Holy Cross Lower Ninth Ward St. Claude
	Neighborhood if not listed:
PHONE NUMBER:	
EMAIL ADDRESS:	
	Please check box if you wish to receive project updates via email
What are Three Prio 1 2 3 	rities for Improvements Needed In Your Neighborhood? CESS B HG Wrade World Micane Marching Section FROM Hue My app
Additional Commen	ts
Additional commen	
Peax	Bay away 1
Peax	Bay away 1
Peax	Bay away 1





The Community Opportunities Plan of Action Comment Sheet December <u>1</u> ² , 2023	
NAME: JUCTE FRENCH	
ORGANIZATION: Suff	_
ADDRESS: Street/Route City State Zip Co	de
NEIGHBORHOOD: Department Bywater Holy Cross Lower Ninth Ward St. Claude	ue
Neighborhood if not listed:	
PHONE NUMBER:	
EMAIL ADDRESS:	
Please check box if you wish to receive project updates via email	
What are Three Priorities for Improvements Needed In Your Neighborhood?	
1. close the Lock	-
2. Use the alternate waterday	7
Additional Comments	
The entitements are Lovely, but	
you cannot guarantee that	
fuiswork will not cause flog	bling
or increase the risk of putule Ho	oding.
I this was in the gorden destrict. Devould not be having this con	Hespits
US Army Corps of Engineerse Mow Orleans District	Dy





December 14, 2023

COMMUNITY OPPORTUNITIES
The Community Opportunities Plan of Action Comment Sheet December 4, 2023
NAME:
ORGANIZATION: NEIGHBORS FIRST FOR BY WATER
ADDRESS: Street/Route /City State Zip Code
NEIGHBORHOOD: Bywater Holy Cross Lower Ninth Ward St. Claude
Neighborhood if not listed:
PHONE NUMBER:
EMAIL ADDRESS:
Please check box if you wish to receive project updates via email
What are Three Priorities for Improvements Needed In Your Neighborhood?
1. PRESERVATION OF HISTORIC CHARGETER
2. RETENTION & INCREASE OF TREE CANOPY
3. <u>REMOVATE OF EXCESS CONCRETE FOR ENTROVMENTED -</u> FRIENDLY WATER FLOW, J.
Additional Comments
4. IMPROVED TRANSPORTATION CORTRIDERS - STREETSF
FLOW
5. AFFORDABLE HOWSING
Note: Information provided, including name, phone number, and address, may be published and SAmpCorps may be subject to release and public disclosure under the Freedom of Information Act.
Engineers. Indy be subject to release and public disclosure under the Predom of imormation Act.





TI	he Community Opportunities Plan of Action Comment Sheet December <u>1</u> 4, 2023
NAME:	Walter Kaith Hurry First Name Last Name
ORGANIZATION:	
ADDRESS:	Street/Routé City State Zip Code
NEIGHBORHOOD:	Bywater 🔲 Holy Cross 🔲 Lower Ninth Ward 🔲 St. Claude
	Neighborhood if not listed:
PHONE NUMBER:	
EMAIL ADDRESS:	
	Please check box if you wish to receive project updates via email 🔲
What are Three Prio 1. <u>Preserver</u> 2. <u>A Our</u> 3.	rities for Improvements Needed In Your Neighborhood?
Additional Comment promier S to eronster	ts I splash parle and amorphous offers heatthcare are not adomiate the
lug our	acquestence to this bookdagle
for this a	i just leave us alone





COMMUNITY OPPORTUNITIES	
The Community Opportunities Plan of Action Comment Sheet December 止, 2023	
NAME: Kathleen Patter First Name Last Name	
ORGANIZATION:	
ADDRESS: Street/Route City State Zip Code	
NEIGHBORHOOD: Bywater Holy Cross Lower Ninth Ward St. Claude	
Neighborhood if not listed: Countilly	
PHONE NUMBER:	
EMAIL ADDRESS:	
Please check box if you wish to receive project updates via email	
What are Three Priorities for Improvements Needed In Your Neighborhood?	
1. NO IOUC	
2. No lock	
3. <u>No tous</u>	
Additional Comments	
A Hlagh I dait live in this	
neighborhood new my Family does.	
this present will destray their way	
of like & home water. It is unnerester	1
The Carris' Schawiar in Hurris cone Katrunz	Γ¢.
broke any trust war might have built	
here.	
Note: Information provided, including name, phone number, and address, may be published and US Army Corps of Engineers. New Orleans District	





		ITY	
Th	e Community Opportuniti Comment She December <u></u> 4, 20	et	
NAME:	OUVIA First Name	KLENV Last Name	-
ORGANIZATION:		X	_
ADDRESS:			
	Street/Route J	City State Zip Code	
NEIGHBORHOOD:	Bywater Holy Cross	Lower Ninth Ward 🔲 St. Claude	
	Neighborhood if not listed:		-
PHONE NUMBER:			
EMAIL ADDRESS:			-
	Please check box if you wish to rec	ceive project updates via email 🔲	
What are Three Priori 1. <u>Safet</u> Po 2. 3	ities for Improvements Needed In V destrian/Bike Crossing	Your Neighborhood? @ Palanel & St. Clau	ide
Additional Comments	3		
What will !	zedone about the vibr	ational impact of 10	2
years construct	ion. Will the army	1 CORPS be responsible	2
about for day	mage incurred, and u	shat sort of process is	
in place for 4	hat. Will man profe	ry values be affected	27_
Will funding	for insulation be	provided for sound	-
	on provided, including name, phone numb ject to release and public disclosure unde		÷





		AITY AITIES	
TI	ne Community Opportunit Comment She December <u></u> 代, 2	eet	
NAME:	KEVIN First Name		
ORGANIZATION:			
ADDRESS:	Street/Route	City Staté Zi	n Codo
NEIGHBORHOOD:		Lower Ninth Ward D St. Clau	
	Neighborhood if not listed:		
PHONE NUMBER:			
EMAIL ADDRESS:	-		
	Please check box if you wish to re	eceive project updates via email]
What are Three Prior	rities for Improvements Needed In	Your Neighborhood?	
	a TIONAL ImpROVEM		
2010 C	STURTURES		
	MAAKET 5		
3. SUPERI			
	e		
Additional Comment	-	LANG TIME TO	
Additional Comment	-	LONG TIME TO	
Additional Comment 10 to 13 N EOURE AN	YEARS IS A VERY A		
Additional Comment 10 to 13 N EDURE AN TUIS 77	YEARS IS A VERY A CONSTRUCTION PRO BOUNDS LIKE GOOD	IMPROVMENT TO	THE
Additional Comment 10 to 13 N EOURE AN TUIS IT ARGA BUT	YEARS IS A VERY A CONSTRUCTION PRO BOUNDS LIKE GOOD WHEN YOU HAVE &	ELDERLY PARANTS	THE
Additional Comment 10 to 13 N EOURE AN TUIS IT ARGA BUT	YEARS IS A VERY A CONSTRUCTION PRO BOUNDS LIKE GOOD	ELDERLY PARANTS	THE



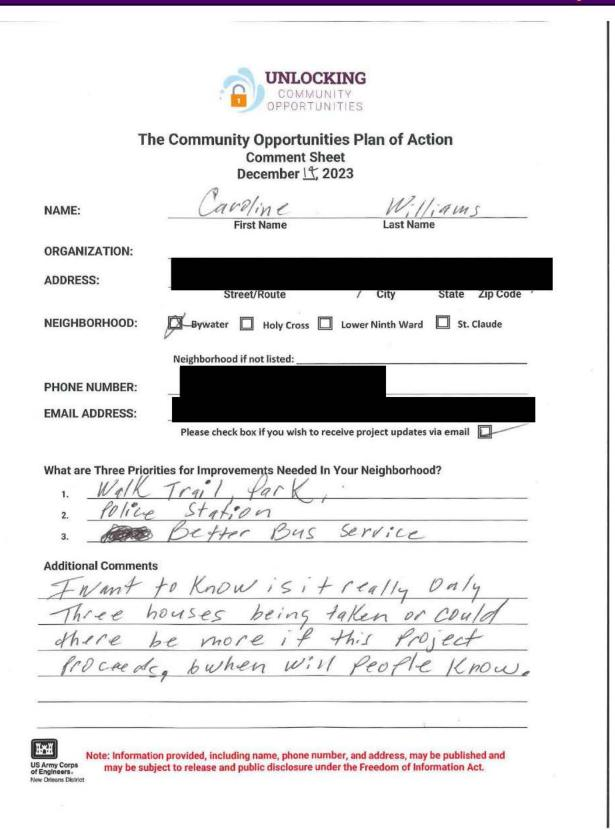


LOCI PROJECT	100		, , , , , , , , , , , , , , , , , , , ,	ICC 4		
			MR. K	-VIN	BLAND	V
						2
					×	
Note: Information provided, inc v Corps may be subject to release a	luding name,	phone num	ner and addre	ss, may be	published and	



-











The Community Opportunities Plan of Action Comment Sheet December <u></u>公, 2023

	First Name	ANDREWS Last Name	
RGANIZATION:	NEIGHBORS F	IRST FOR BYWATER	
DDRESS:	Street/Route	City State Zip Code	
EIGHBORHOOD:	27	Lower Ninth Ward St. Claude	
,	Neighborhood if not listed:		
HONE NUMBER:			-
MAIL ADDRESS:			_
	Please check box if you wish to re-	ceive project updates via email 🛛 🕅	
hat are Three Prioritie	es for Improvements Needed In	Your Neighborhood?	
1. RE PA	VED STREETS		_
2. FILL	IN COMPLETELY	THE MRGO AND RET	KRA
		AT WERE THERE BEFO	

THIS SEEMS LIKE A TREMENDOUS AMOUNT OF TAX PAYER DOLLARS THAT BENEFITS ONLY BARGE COMPANY FLEET OWNERS. IF THEY ARE PUSHING THIS AGAIN AND IF THIS IS SO IMPORTANT FOR THE BARGE COMPANY'S BOTTOM WINE MAKE THEM PAY FOR IT WITH LOCK TOLLS DON'T USE MY TAX DOLLARS TO IMPROVE THE BOTTOM LINE Note: Information provided, including name, phone number, and address, may be published and MAY DOELARS TO IMPROVE THE BOTTOM AL Note: Information provided, including name, phone number, and address, may be published and MAY DOELARS TO IMPROVE THE BOTTOM AL Note: Information provided, including name, phone number, and address, may be published and MAY DOELARS TO IMPROVE THE BOTTOM AL NOTE: Information provided, including name, phone number, and address, may be published and MAY DECOMPANY BARGE FLEET OWNERS!





Т	he Community Opportunities Plan of Action Comment Sheet
	December <u></u> / 2023
IAME:	Beverly Andrews First Name Last Name
ORGANIZATION:	NFB
ADDRESS:	
	Street/Route City State Zip Code
NEIGHBORHOOD:	🛛 Bywater 🔲 Holy Cross 🔲 Lower Ninth Ward 🔲 St. Claude
	Neighborhood if not listed:
PHONE NUMBER:	
PHONE NUMBER: EMAIL ADDRESS:	
	Please check box if you wish to receive project updates via email
EMAIL ADDRESS:	Please check box if you wish to receive project updates via email
EMAIL ADDRESS: What are Three Prio	
EMAIL ADDRESS: What are Three Prior 1. <u>Street</u> 2	rities for Improvements Needed In Your Neighborhood?
EMAIL ADDRESS: What are Three Prior 1. <u>Street</u> 2	rities for Improvements Needed In Your Neighborhood?
EMAIL ADDRESS: What are Three Prior 1. <u>Street</u> 2. 3. Additional Comment	rities for Improvements Needed In Your Neighborhood?
EMAIL ADDRESS: What are Three Prior 1. <u>Street</u> 2. 3. Additional Comment <i>Widening</i>	rities for Improvements Needed In Your Neighborhood? repairs !! ts the lock does not benefit the
EMAIL ADDRESS: What are Three Prior 1. <u>Street</u> 2. 3. Additional Comment <i>Widening</i>	rities for Improvements Needed In Your Neighborhood?
EMAIL ADDRESS: What are Three Prior 1. <u>Street</u> 2. 3. Additional Comment <i>Widening</i>	tities for Improvements Needed In Your Neighborhood? repairs !! ts the lock does not benefit the ds along the capal.
EMAIL ADDRESS: What are Three Prio 1. <u>Street</u> 2. 3. Additional Comment <u>Widering</u> Deighbachood	tities for Improvements Needed In Your Neighborhood? <u>repairs</u> ts <u>the lock does not benefit the</u> <u>ds along the canal</u>





The	Community Opportunities Plan of Action Comment Sheet December <u>K</u> , 2023
14	
NAME: MA	Ed MRS FRANK LAPLACA First Name Last Name
ORGANIZATION:	HOME OWNER RESIDENT
ADDRESS:	Street/Route City State Lip Sout
NEIGHBORHOOD:	Bywater Holy Cross Lower Ninth Ward St. Claude
	here and here
PHONE NUMBER:	viveignuomood in not insteatv
EMAIL ADDRESS:	
EMAL ADDITEOU.	Please check box if you wish to receive project updates via email
What are Three Prioritic	es for Improvements Needed In Your Neighborhood?
1. THE STREE	ET IN FRONT OF MY HOME NEEDS TO,
2. BF ELEV.	ATED A COUPLE OF FEET, BECAUSE ITS
3. LOW AND	
Additional Comments	METAL
ALSO-ON THE	OLD ELIVATED ROADWAY RAMPS, THE POLE IE BRIDGE RAMPS, NEED TO BE ENTHER OR REPLACED AND PAINTED AFTER-
LIGHTS ON TH	E BRITGE RAMPS, NEED TO BE EITHER
SAND BLAST	ED OR REPLACED OF PAINTED AFTER
CLEANED, BEL	AUSE ALL POLE LIGHT ARE RUSTY VERY
BAD, AND H	AVE BEEN IN THIS BAD CONDITION
SINCE 195	9 WHEN WE MOVED HERE
US Army Corps of Engineers. Now Orleans District	n provided, including name, phone number, and address, may be published and ct to release and public disclosure under the Freedom of Information Act.





т	ne Community Opportunities Plan of Action
	Comment Sheet December <u>(</u> , 2023
NAME:	Cara Stewart First Name Last Name
ORGANIZATION:	
ADDRESS:	Street/Route City State Zip Code
NEIGHBORHOOD:	Bywater Holy Cross Lower Ninth Ward St. Claude
	Neighborhood if not listed:
PHONE NUMBER:	
EMAIL ADDRESS:	
	Please check box if you wish to receive project updates via email
What are Three Prior	ities for Improvements Needed In Your Neighborhood?
1. <u>Ability</u>	
2. Not ha	ving additional flood risk due to dreadying
3. Not h	aving my have demaged or become difficult s to live at due to hoise + traffic + construct
Additional Comment	s to live at due to hoise A traffic & construct
this see	us like a huge tax payor funded projec.
this see	"etficency" for oil ges/ suppling industr
this see	"etficency" for oil ges / shipping induct
this see to improve but that w for residou	ins like a huge tax payer funded project "etficency" for oil ges / shipping industr ill offer no benifit and MANY draw backs be of the upper + lower 9th word. As a
this see	ins like a huge tax payer funded project "ethicency" for all ges/suppling industr Il offer no benifit and MANY draw backs be of the upper + lower 9th word. As a in Holy Cross I do not support this and
this see to improve but that w for residous home owner warry that	ins like a huge tax payer funded project "ethicency" for all ges/suppling industr Il offer no benifit and MANY draw backs be of the upper + lower 9th word. As a in Holy Cross I do not support this and







The Community Opportunities Plan of Action Comment Sheet December 14, 2023

	MAXWELL First Name	Last Nam	ie
ANIZATION:			
RESS:	Street/Route	City	State Zie Cade
HBORHOOD:	Bywater Holy Cross	City	State Zip Code
	Neighborhood if not listed:		
NE NUMBER:			
L ADDRESS:			
	Please check box if you wish to re-	ceive project updates	via email 🔲
	Please check box if you wish to re-	ceive project updates	via email 🔲
are Three Prio	Please check box if you wish to re rities for Improvements Needed In		
		Your Neighborhoo	
3	rities for Improvements Needed In	Your Neighborhoo	od?
·	rities for Improvements Needed In	Your Neighborhoo	od?
, 	rities for Improvements Needed In	Your Neighborhoo	od?
·	rities for Improvements Needed In	Your Neighborhoo	od?
ional Commen	rities for Improvements Needed In	Your Neighborhoo	od?
ional Commen	ts	Your Neighborhoo	nd?
ional Commen E Port Hu Justiq T	ts HAS FULLED OUT + THE D	Your Neighborhoo Avece Traces which IE	nd? 10 (5 μτ 21)00 411 Do 60
ional Commen E Port Hu Justicy T Subt With	ts HIS. I'M FULLY OF A ITH YOU BRETIER BULL	Your Neighborhoo Ne LE Tracefo SED, IF	IC LSWT ENOU YOU DO 60 OF CLIMATE
ional Commen E Port Hu Justicy T Subt With	ts HAS FULLED OUT + THE D	Your Neighborhoo Ne LE Tracefo SED, IF	IC LSWT ENOU YOU DO 60 OF CLIMATE



Note: Information provided, including name, phone number, and address, may be published and may be subject to release and public disclosure under the Freedom of Information Act.





The	e Community Opportunities Plan of Action Comment Sheet December <u></u> , 2023
NAME:	MARGIC PERCZ First Name Last Name
ORGANIZATION:	
ADDRESS:	Street/Daute City State Zin Code
NEIGHBORHOOD:	Street/Route City State Zip Code Bywater Holy Cross Lower Ninth Ward Image: St. Claude
	Neighborhood if not listed:
PHONE NUMBER:	
EMAIL ADDRESS:	
	Please check box if you wish to receive project updates via email 🔲
What are Three Priorit	ies for Improvements Needed In Your Neighborhood?
1. SAFETY	
2. HEALTHI	ER + AFFORDAZLE FOOD
3. BETYER	59REEY 5
Additional Comments	
	SONO THE BILLIONS OF TAX DOLLARS
	THIS WILL NEVER FOULD THE BENEFIT
TO THE CON	MUNITY. IT WILL ONLY MAKE
	KTIONS RICHER. IF THE PORT OF NEW DRIEANS
DOEST SEE TH	E BENEFIT OF IT, THEN HOW CAN THIS BE
JUSTIFICS? THIS	WILL MOST LIKELY MOVE FORWARD. IF IT DOES, THEN I
1.1.1.1	4E COMMUNITY WILL DER IMPROVE AND NOT BE FORGOTTEN.
Note: Information	n provided, including name, phone number, and address, may be published and public disclosure under the Freedom of Information Act.





Th	e Community Opportunities Plan of Action
	Comment Sheet
	December <u>1</u> , 2023
NAME:	Lucinda Broussand First Name Last Name
ORGANIZATION:	
ADDRESS:	
NEIGHBORHOOD:	Bywater Holy Cross Lower Ninth Ward St. Claude
	Neighborhood if not listed:
PHONE NUMBER:	
EMAIL ADDRESS:	None
	Please check box if you wish to receive project updates via email
What are Three Priorit	ies for Improvements Needed In Your Neighborhood?
1. SOUNO	
2. CRIME	
3. TRaffic	2
Additional Comments	
	A





	he Community Opportunities Plan of Action Comment Sheet December <u>(</u> 1, 2023
IAME:	Marie Broussard-Nutter First Name Last Name
ORGANIZATION:	Myself
ADDRESS:	Street/Route City State Zip Code/
NEIGHBORHOOD:	🔲 Bywater 🔲 Holy Cross 🔲 Lower Ninth Ward 🔲 St. Claude
	Neighborhood if not listed: UDPer 9Th Ward
PHONE NUMBER:	
EMAIL ADDRESS:	
	Please check box if you wish to receive project updates via email
What are Three Price	orities for Improvements Needed In Your Neighborhood?
0 .	prate Landgrabbing - To Stop Fic and Train delays, ts
1. <u>Cvim</u> 2. <u>Corp</u> 3. Tvat	prate Landgrabbing - To Stop Fic and Train delays, ns
1. <u>Cvim</u> 2. <u>Corp</u> 3. Tvat	prate Land grabbing - To Stop fic and Train delays, its
1. <u>Cvim</u> 2. <u>Corp</u> 3. Tvat	prate Land grabbing - To Stop fic and Train delays, its





8
The Community Opportunities Plan of Action Comment Sheet December <u>녀</u> , 2023
NAME: Shannon Faulstide First Name Last Name
ORGANIZATION:
ADDRESS: Street/Route() City State Zip Code
NEIGHBORHOOD: Dywater Holy Cross Lower Ninth Ward St. Claude
Neighborhood if not listed:
PHONE NUMBER:
EMAIL ADDRESS:
Please check box if you wish to receive project updates via email 🔟
What are Three Priorities for Improvements Needed In Your Neighborhood?
1
2.
3
Additional Comments
- property value disruption due to construction
- flood risk during construction
- public health concerns due to ground water contamination
- this project will go on for an entire generation
IF stanted for no raded value other than a blip of profits for commerce which will never make it
Note: Information provided, including name, phone number, and address, may be published and
New Orleans District buck with all community
0





"wawers about 1.1 will - WOYMY how many äl applie Such Inent rantami nons materi al TY WITEVIA Safe In Alsper'so NO Mil λA oF 11 La. pub. Sprucing NO amoun up WA Dotential Inno the) ric 12 asse hudf Aha hl h this that Will Um DVO resu in **Here** Note: Information provided, including name, phone number, and address, may be published and may be subject to release and public disclosure under the Freedom of Information Act. US Army Corps of Engineers. New Orleans District





11	ne Community Opportunities Plan of Action Comment Sheet
	December <u>件</u> , 2023
IAME:	Samo DeBarron
	First Name Last Name
ORGANIZATION:	
ADDRESS:	
	Street/Route City State Zip Code
NEIGHBORHOOD:	Bywater Holy Cross Lower Ninth Ward St. Claude
	Neighborhood if not listed:
PHONE NUMBER:	
EMAIL ADDRESS:	
IMAIL ADDKE22:	
	Please check box if you wish to receive project undates via email
	Please check box if you wish to receive project updates via email 🔲
Vhat are Three Prio	Please check box if you wish to receive project updates via email
1	rities for Improvements Needed In Your Neighborhood?
1 2	rities for Improvements Needed In Your Neighborhood?
1 2 3 Additional Comment	rities for Improvements Needed In Your Neighborhood?
1 2 3 Additional Comment	rities for Improvements Needed In Your Neighborhood?
1 2 3 Additional Comment	rities for Improvements Needed In Your Neighborhood?
1 2 3 Additional Comment	rities for Improvements Needed In Your Neighborhood?
1 2 3 Additional Comment	rities for Improvements Needed In Your Neighborhood? Is Needings viewe keen lipty disappointing. I can e my fay dollars are
1 2 3 Additional Comment	rities for Improvements Needed In Your Neighborhood?
1 2 3 Additional Comment	rities for Improvements Needed In Your Neighborhood? Is needings viewe keen lipty disappointing. / Can e my fay Aellans are

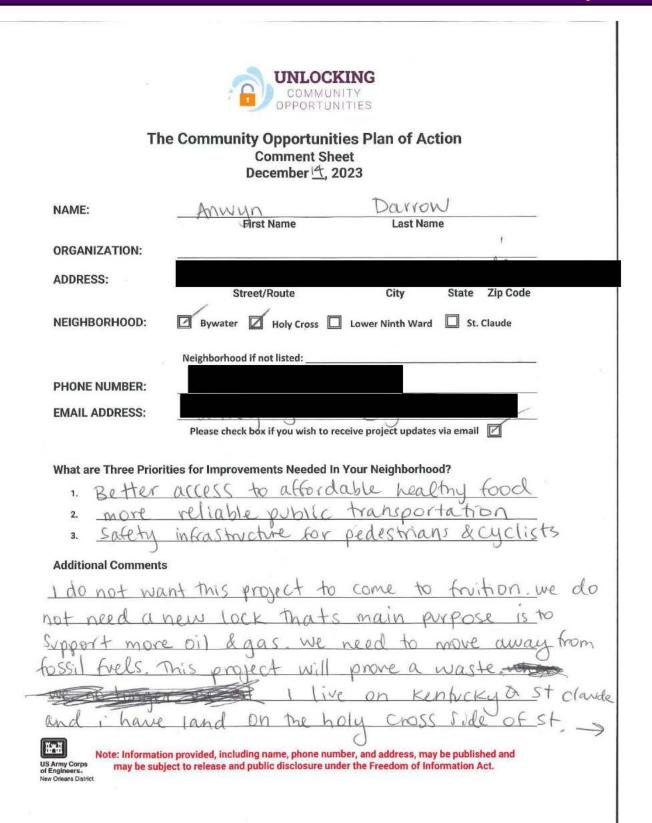




500 arn nei Munifies 10 am In 2 the communi A m 1-1-10 0 H-H Note: Information provided, including name, phone number, and address, may be published and may be subject to release and public disclosure under the Freedom of Information Act. US Army Corps of Engineers. New Orleans District











claude between Jordan St & sisterst. I have life trees building been plantine itre and 6 tha XXX Oh olans grow TO ream is tree Thi d 5 and build houce CA mis That iono le Ct Spale C nished Wil in accessible C who pollutant Knows what 5 Will you do at gard Din rere too loud there founda tion will be ame 10 ch Idren There with pe MU havine PON inwanted. 15 Drif OCK VnneCe Son and rund orleans Solrace New wh 10 structure Development to oud 11 intra Improve th This 1/120 LOCK 1000 0 ns C lives Improve The 01 New Olleanians. no-NI NO benefit. VS we See wil ha (m) and whose The ladies domes are wha here They th JOU ens 100 vah how will 0 housine hot UST Dny ad In OI nau TOO Sma new home heir home a deserve are Nen hom 08 00 lbt 10 de more nan ney Serve Ma O 0-6 no he Inconvience ton Their ives 10 re part VP O who V 0 home 20 10 5 Makino of a uprooted 60 force shame 60 bn this project Shame on Note: Information provided, including name, phone number, and address, may be published and Those who are 101 1+ H.H may be subject to release and public disclosure under the Freedom of Information Act. US Army Corps of Engineers. ane District do not want it We





Email Comments



The Community Opportunities Plan of Action **Comment Sheet** December 13, 2023 NAME: HARRIS Amalyn **First Name** Last Name **ORGANIZATION:** ADDRESS: Street/Route City State Zip Code **NEIGHBORHOOD:** Bywater 🖾 Holy Cross 🔲 Lower Ninth Ward 🔲 St. Claude Neighborhood if not listed: PHONE NUMBER: EMAIL ADDRESS: Please check box if you wish to receive project updates via email What are Three Priorities for Improvements Needed In Your Neighborhood? Blight removal Commercially Zoved Areas 1. int OCAL businesses in commercially zoned Areus 2. Ferry Dotween Holy (POSS AND water 3. Additional Comments A Serious Since AUde AVE. hAS FINA St people, like Saukofa en shen to tru evelope how stopped by permit issues. act eave of operti AUDE wners St A ONG development AVe re ro. A veep 01 Sto 0 ho Irg



Note: Information provided, including name, phone number, and address, may be published and US Army Corps of Engineers. New Orleans District may be subject to release and public disclosure under the Freedom of Information Act.





MAUCILE dingr long Also St. Ave the A e RC e AS COL ON 5 0 N 06 7 MAR in uft 01 0 No NOAL De ing ec Do slake STATE Se ess N 50 N A 0 5 Jone 0 en 20 0 6 D ed 10 10 LAIMS ne Store MU C NRC ho 112. U he A in ear D Electruc A 10 D ANCE OC nes WI 0 AS lombit ino 0 decided ilia vt An C nate M 100 MA 0 tion ER is VA been Olvia sens a 0 Neva eCAC eanwh 10 NP VONA in en 6 AC e A P nor 0 CONSTRUC. the -102 from 00 AWAL 05 il to e ross er nr QQ 1 0 well 20 ter 0 neu DOA uga 0 LACIG An RASC or 25 0010 make 01 WATION AND ٤ 1 ON stea HON, ing n 5 nental A ho 19 Uga houd 5 OUL 0 FOC US 0 ROSS 0 Oly Q 0 (



Note: Information provided, including name, phone number, and address, may be published and may be subject to release and public disclosure under the Freedom of Information Act.





Gather Virtual Room Comments

ID	Comment Date	First Name	Last Name	Neighborhood	What improvements are most important to you?	Comment
					Noise Reduction, Economic Opportunities, Transportation and Traffic	Insulation and sound proof windows would be very welcome. Maintained parks would be amazing. Economic incentives for businesses to open (like a real grocery store on the lower ninth ward side of st. claude would be big boon to the neighborhood). A permanent walking/biking bridge would make the lower nine a real part of the city and less cut off. In Bywater, a bridge on St Claude that passes over the railroad tracks would also be nice.
V1	12/7/2023			Holy Cross	Improvements, A permanent bridge on St Claude would be dreamy	The Lower Nine just feels separated from the city by the canal, and this project in the short term would make that worse, but if in the long term, investment were made to solve the separation of the area from the rest of the city and also beautify the area, there would be a case for popular support.





ID	Comment Date	First Name	Last Name	Neighborhood	What improvements are most important to you?	Comment
						Please purchase all the homes most affected by this project. The city has not made any attempts to restore our neighborhood or foster new development. This project will absolutely tank home values, leaving people trapped in the devalued assets. No amount of sound proofing or re routing traffic will mitigate the loss of equity/value and stop the destruction of generational wealth through homeownership. This project does not benefit the public and there is no evidence that this will directly
						benefit the communities most affected. Do the corporations driving barges pay money to the port to pass? A toll system should be implemented to repay the community for the inconvenience and devastating disruption.
						Will the construction companies be providing jobs to people in the community?
						Sound and vibration is addressed in the virtual boards but what about airborne hazards such as dust and contaminants? What is the plan to reduce the air pollution?
		Marc	Apost	Lower Ninth	Quality-of-Life Improvements, Economic Opportunities,	Whether there is a temporary bridge or not this project will ultimately cause massive automobile emissions from traffic backups. How will this affect air quality over the 10+ years?
V2	12/10/2023	0	olico	Ward	Home values	





ID	Comment Date	First Name	Last Name	Neighborhood	What improvements are most important to you?	Comment
			Wilso			I am against this project. The 13-year, \$1 billion project would only benefit shipping companies. By moving the lock 12 blocks further into the neighborhood, the higher water table from the Mississippi River would put tremendous pressure on the levee walls beside private homes. The historic bridge will be destroyed and its massive concrete base dynamited. Constant pounding to install pilings will shatter the foundations of nearby Victorian-era shotgun homes. New bridge ramps will extend further into the neighborhood, homes will be seized and torn down through eminent domain. Toxic sediment lying at the bottom of the Industrial Canal will be unearthed, not far from a brand new public high school. A 1997 McKnight study proved there are carcinogenic materials remaining from World War I era that would be disturbed without a safe disposal plan, raising public health risks. Needless to say, commercial investment in our neighborhood will come to a complete stop. Property values will plunge and traffic to and from New Orleans will be permanently stalled. Both bridges will be up for longer periods, simultaneously. Fifty thousand people who live east of the canal who need to travel over the bridges will require at least an extra 20-30 minutes each direction. Traffic will be backed up for blocks. All this dislocation so that two barges can travel through the canal at the same time! The Corps refuses to consider other sites in more rural areas where there is less traffic and human habitation. To add insult to injury, if the walls were to burst again, the government would not be liable for damages; homeowners bear all the risk. A billion dollars is a lot of money, especially in Louisiana, where we could use those badly needed funds to rebuild our eroding coast. Residents of the Lower Ninth Ward and Bywater want Congress to defund the lock expansion project in the Lower Ninth Ward to
V 3	12/11/2023	Zac	n	Bywater		save our lives and community.





ID	Comment Date	First Name	Last Name	Neighborhood	What improvements are most important to you?	Comment
V4	12/12/2023	Dan	Lang	Holy Cross	Noise Reduction, Quality-of-Life Improvements, Cultural Resources Documentation	Stop the Locks! This is a residential neighborhood that will be inaccessible and unlivable if 10-15 years of industrial construction occur. It will only enrich Donald Trump's billionaire buddy Boysie Bollinger and it will not benefit New Orleans or its residents. Save the Ninth Ward as a place where people live!
V5	12/12/2023	Alexis	Erkert		Noise Reduction, Quality-of-Life Improvements, Economic Opportunities, Transportation and Traffic Improvements, Cultural Resources Documentation	As a homeowner in and resident of Holy Cross, I am vehemently opposed to the replacement of the lock at the holy cross bridge. Taking into account all of the above factors related to our quality of life (noise, ease of transportation, access to economic opportunities, preservation of cultural resources, etc), this waste of taxpayer dollars will be hazardous to our community's health, put homeowners at risk of increased flooding, disrupt traffic and access to local businesses, and will diminish our property values during prolonged construction. If the Corps is actually taking community input into account, it will not proceed with this project.
V6	12/12/2023	Micha	Thear	Lower Ninth Ward, Holy Cross, St. Claude	Noise Reduction, Quality-of-Life Improvements, Economic Opportunities, Transportation and Traffic Improvements, Cultural Resources Documentation	Police Presence / Neighborhood Security; Supermarket; Urgent Care Center; Staffed Study Groups; Counseling services; Mentorship relationship programs similar to Big Brothers/Sisters, Four-H; Vocational School





ID	Comment Date	First Name	Last Name	Neighborhood	What improvements are most important to you?	Comment
V7	12/13/2023	Leah	Henn essy	Bywater	Noise Reduction, Quality-of-Life Improvements, Economic Opportunities, Transportation and Traffic Improvements	How can the Music Box Village located adjacent to this project survive and thrive during this expansion? We need to be considered in quality of life projects that could benefit residents and keep bringing people to the area to the benefit of local business. This project stands to take some of our space and hinder our business which is heavily impacted by noise and construction.
V8	12/13/2023	Leah	Henn essy	Bywater	Noise Reduction, Quality-of-Life Improvements, Economic Opportunities	Please advise as to whether Music Box Village and our new offices are considered subject to impact. 4557 N Rampart St
V9	12/13/2023	Leah	Henn essy	Bywater	Noise Reduction, Quality-of-Life Improvements, Economic Opportunities	How could an impacted business like Music Box Village at 4557 N Rampart benefit from this kind of work. Could our business be supported to launch new internships and programming for youth and to develop parts of our property with green space? Other than noise, which will be intense, how will our property be affected?
V1 0	12/13/2023	Leah	Henn essy	Bywater	Noise Reduction, Quality-of-Life Improvements, Economic Opportunities	Fund job skills training at Music Box Village in welding, engineering and design, carpentry. An infusion of funds could turn our warehouse into a maker space providing a wealth of education opportunities. Supoirt the site financially so that it can be open for respite and play on weekends.





ID	Comment Date	First Name	Last Name	Neighborhood	What improvements are most important to you?	Comment
V1 1	12/13/2023	Colin	Myer s	Bywater	Noise Reduction, Quality-of-Life Improvements	The biggest problem with this project is that it makes us more vulnerable to damage from hurricanes. Did we learn nothing from MRGO during Katrina? The second biggest problem is that this will benefit a small number of transportation companies at the expense of those who live in the area. Traffic will be worse, noise will be worse, commuting across the St Claude bridge will be worse than it already is. The next biggest problem is that it is a waste of resources. The timeframe to break even on this project is far too long. And 13 years is much too long for anyone to endure for any construction project. Moreover, nothing in this city is ever completed on schedule, and this will turn out to be a giant waste of money all involved, one that makes everyone's lives worse. The city needs to focus on the one thing people need and are asking for across the board, which is affordable housing.





		-			1	
						I have so many concerns about this proposed lock expansion project, but I'll start with the ones that effect me personally the most. I live on Jourdan ave, next to the canal, in a house I spent years building myself. I would never want to leave the little paradise I've made for myself here in this neighborhood I love, but I refuse to live in a massive construction zone for decades of my life. It's not just the noise and vibration, it's also the heavy traffic that would undoubtedly be added to my street, and the general look and feel of the neighborhood. I walk my dog every morning on the levee, like lots of my neighbors. Lots of people fish on the banks of the canal on both sides of the existing lock, and these quiet peaceful spaces to catch fish or go on a walk are going to be turned into as close to the opposite as I could imagine.
						I imagine if the project gets approved for funding I'll want to sell my house, but what will it be worth? The property and everything I've built on it is everything I own; will the Army Corps compensate me for the loss in value? For the lost time? My house is relatively modest in size, but I've poured my heart into every little detail, countless hours to make my house really mine. Of course I think it's only fair that if the project goes forward homeowners are compensated for their losses, but even if that check is written, and I won't be holding my breath, there are so many things that would be impossible to put a dollar value on.
						The fact that the neighborhoods that are slated to be destroyed by this project are the same neighborhoods that were already destroyed as a direct result of another poorly planned army corps project, the MRGO canal, makes it even worse. This neighborhood has fought an uphill battle since Katrina, and it feels like it is finally making some real progress. There are lots of things we're excited to keep fighting for, like the extension of the streetcar line down st. Claude all the way to Arabi, which is in the city's master plan. But if this project is approved our tenuous progress will undoubtedly be all lost, and forget about the streetcar, since the proposed new bridge doesn't allow for it.
V1 2	12/15/2023	James	Stram	Lower Ninth Ward	Noise Reduction, Quality-of-Life Improvements, Transportation and Traffic Improvements	I will likely move, as will many others, but many others will have no choice but to stay. We all know construction projects always take longer than expected in general, but here in New Orleans that difference between estimates and reality is almost comical if it wasn't so tragic. Think about how long the Florida ave drainage project has been going on, or how long it took to repaint the Claiborne bridge 10ish years ago. Hell, they've had one lane of the bridge closed for what feels like 6 months now and there has been literally no work completed. This means given the 13 year estimate we have no idea how long this project will take, but it is completely reasonable that it could last for an entire





generation or longer.

The impacts described so far are assuming everything goes according to plan. The risks a project like this poses if things go wrong are hard to even imagine, except for the people that were here when the MRGO brought Katrina's floodwaters into our streets and homes, for those people it is unfortunately not hard to imagine at all. The deconstruction of the existing lock is especially concerning to me, due to the scale of the structure, it's integration into flood control systems, and the fact that there isn't a wealth of knowledge from similar projects to inform the engineers tasked with this monumental project. Even the theoretically simpler task of extending the river levees into the neighborhood still poses a risk just due to the critical nature of those structures.

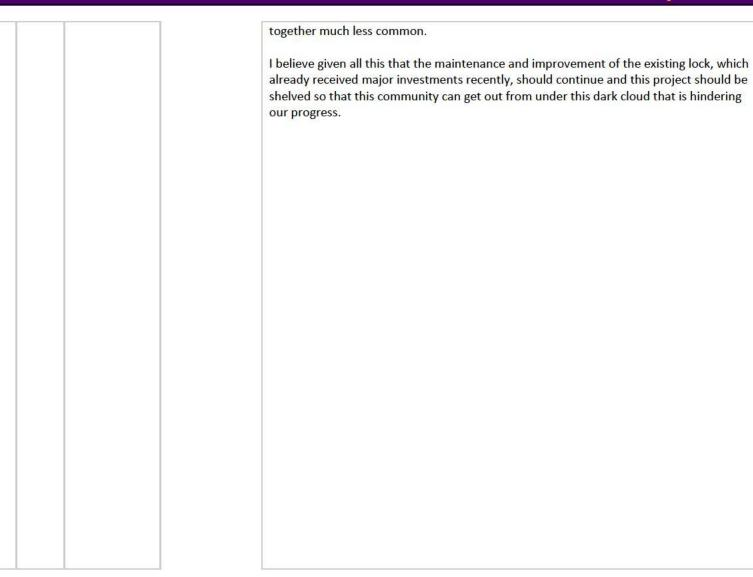
The environmental impacts are also troubling, and bring up similar concerns about environmental justice. The sheer scale of contaminated material which will need to be dredged makes any kind of testing inherently difficult, and unreliable. The impact of hurricanes during construction is extremely hard to plan for, but is a very real possibility. The area of wetlands between Claiborne and Florida, while not an old growth Cypress swamp are still very valuable habitat which will be destroyed, and deserves careful evaluation for the presence of any endangered species.

These local impacts, and the related issues of justice, should be factored into the cost side of the cost benefit analysis. Equally, on the benefit side of the equation, who actually stands to benefit must be properly and independently studied, because if the calculated "return on investment," which isn't all that high to begin with, isn't actually going to enrich the American people, but rather a few key players in a specific industry, then the project can no longer be justified. Since it's the math that is really going to make the biggest impact in the fate of the project, I think it's critical that unbiased independent entities are brought in to analyze the economics, and other data. As someone who walks along the canal every day, the numbers that have been presented as fact regarding average wait times for barges, and other important information, seem to be based in a completely different reality.

Finally, as emerging technology like AI continue to disrupt the status quo of many industries I think it's critical to think about what changes might be coming to the way the industrial canal is used in the next 30 - 100 years. I think it's entirely possible that by the time the project is finished, or maybe sometime shortly after there could be changes that are hard to imagine today; perhaps self propelled and self piloting barges controlled by a centralized system, making the need for tugs pushing large numbers of barges











ID	Comment Date	First Name	Last Name	Neighborhood	What improvements are most important to you?	Comment
V1 3	12/18/2023	Leah	Lykins	Lower Ninth Ward, Holy Cross	Economic Opportunities	Job Skills Training: My NOLA-based company evaluates the outcomes of over 100 job training programs throughout the city region. I'd like to caution you against reinventing the wheel and expending resources on low feasibility, low desirability, and low viability avenues of job training that so often capture the enthusiasm of donors. It is my opinion that your best avenue for providing job skills training would be to partner with New Orleans Career Center to form a satellite training credential out of the Sanchez Community Center, for a number of reasons. Regardless, it would be a pleasure to help advise in your job skills training approach as I have spent the last 5 years measuring and evaluating their quality and partner with GNO Inc's CareerGuide.





ID	Comment Date	First Name	Last Name	Neighborhood	What improvements are most important to you?	Comment
ν1				Lower Ninth Ward, Holy	Quality-of-Life	Quality of Life Improvements Recommendation to Establish a Commercial Corridor Program. Please me and my neighbors gain the commercial establishments we so deserve. While the ACE project has unprecedented potential, it raises concerns about our neighborhoods' long-term integration with the city and their attractiveness as places to live and invest. As you can see, this perception is already harming our neighborhoods. Without significant efforts to build vibrant commercial corridors in the Lower Ninth Ward and Holy Cross, the project risks solidifying a sense of isolation and undermining the potential of these neighborhoods for decades. ACE should set aside \$5 Million or more for the sole purpose of distributing grants to advance 2 commercial corridors in accordance with the following thesis: "Grants are made to prospective or existing local business owners of establishments that meet unmet commercial needs of the Holy Cross and Lower Ninth Ward neighborhoods." Needs that are already met that would not qualify are convenience stores, gas stations, community gardens, and green spaces. We have more of these than necessary. Our neighborhoods unmet needs are: restaurants, coffee shops, bars, grocery stores, and healthcare facilities. Of these types of establishments, we have virtually none. To distribute these funds, I suggest a board formed by vetted neighborhood volunteers with experience in business development and representatives from Lowernine.org and Holy Cross Neighborhood Association. An ambitious and attainable goal would be to contribute to 1 or 2 new commercial establishments per year. Imagine the opportunity. Investing \$5 million is minimally significant and its potential return is unparalleled. Compared to other projects of similar cost, this initiative offers a unique opportunity to deliver lasting economic benefits, enhance neighborhood perception, and directly improve residents' quality of life in months, not decades. I offer two quotes from experts on quality of life to bolster my request! Jane Ja
4	12/18/2023	Leah	Lykins	Cross	Improvements	proximity to where people live." Charles Montgomery, an urbanist known for his





ID	Comment Date	First Name	Last Name	Neighborhood	What improvements are most important to you?	Comment
						insightful writing on cities, happiness, and social connection said: "The small change of walking to the store instead of driving, for example, brings with it a cascade of benefits: health, social connection, environmental sustainability, and even economic vitality." Indeed, the clinking of groceries in a reusable bag, the friendly chat with the barista, the shared sidewalk dance with a neighbor – these everyday errands are the threads that weave a vibrant tapestry of community, essential for a high quality of life and they are most at risk in the neighborhoods downriver of your decades long canal project. Thank you for considering my response. Please may we discuss this line of thinking together? For example, I would greatly appreciate an opportunity to help establish the thesis behind the distribution of grant funds to ensure awards are highly desirable endeavors. With a background in human-centered design thinking and entrepreneurship and as a local resident for 13 years, it would be a delight to help in any way I can, including gathering local support and conducting discovery research.
V1 5	12/18/2023	Leah	Lykins	Lower Ninth Ward, Holy Cross	Noise Reduction	Please will you provide more information about vibration damage and how the transportation of supplies will or will not harm residential structures? I was very concerned about that upon entering the community meeting, but did hear that most materials will NOT be entering the project from the east (I live in Holy Cross). I'd greatly appreciate solid details on what types of damage we should or should not expect to the foundations of our homes, as my house already shakes when a truck drives by on Fats Domino Ave. Thank you for reading.





ID	Comment Date	First Name	Last Name	Neighborhood	What improvements are most important to you?	Comment
V1 6	12/18/2023	Leah	Lykins	Lower Ninth Ward, Holy Cross		Please do not build community gardens and green spaces in lieu of other suggested improvements. We actually have more green space than any other part of the city and the community gardens we do have are plentiful, unloved, and poorly managed. They simply are not an unmet need within our community.
V1 7	12/18/2023	Leah	Lykins	Lower Ninth Ward, Holy Cross	Transportation and Traffic Improvements	The temporary St Claude Bridge and replacement St Claude Bridge could be a huge opportunity for us. The current bridge is unwelcoming and dangerous for pedestrians and bicyclists. I would be so delighted to see a new bridge built with the goal of increasing pedestrian and bike traffic between the two sides of the canal. Truly, creating greater connectivity with the other side of the city will one of the most economically advantageous parts of the project. There would be positive effects like more commercialization of st claude ave. I would recommend collaborating with the folks at bikeasynola during the design phase of both bridges, so that you make bake some local support into those projects.





ID	Comment Date	First Name	Last Name	Neighborhood	What improvements are most important to you?	Comment
						Please allocate \$1 Million specifically to the beautification of St. Claude Avenue. The Lower Ninth Ward and Holy Cross are neighborhoods that have survived one of the largest and deadliest engineering disasters in history, the failure of the levees. I recommend the ACE acknowledges the resilience of this area by elevating what has made them so very special.
						Here are some examples of cost efficient ways to dramatically improve the appearance of St. Claude Avenue and environs, which are the areas with the most potential for a thriving commercial corridor:
						1) Historical markers. There are many areas in the neighborhood that warrant a historical marker sign such as the steamboat houses, the former site of the largest slave plantation in all of New Orleans, the old streetcar line, and the street of music legend Fats Domino. I would recommend 5 to 10 historical markers to place within the Holy Cross and Lower Ninth Ward neighborhoods.
						 2) Street pole banners. Street pole banners can quickly add to the beautification of a neighborhood. Already, electrical boxes are wonderfully painted along parts of St Claude Ave throughout Marigny, Bywater, and Holy Cross. The artists behind these electrical box designs would be great sources of street pole banner designs! 3) A Katrina Memorial Sculpture walk. Place 10 sculptures within the lower 9 and holy
						cross neighborhoods and connect them by a recommended walking route. 4) A collaboration with Ninth Ward artist Brandan Bmike Odums. You can find some of Bmike's amazing murals throughout the Bywater neighborhood, especially along Press St. They are truly remarkable and highly respected throughout the city. 5 Murals in
					Quality-of-Life	collaboration with Bmike on St. Claude Ave could transform an area of blight into an area of cherished beauty. He works with local students as well. It's possible some collaboration with the students of MLK Jr High School on Claiborne Ave could work.
V1 8	12/18/2023	Leah	Lykins	Holy Cross	Improvements, Cultural Resources Documentation	Please can we discuss this line of thinking further? There are other folks in town with some previous experience in beautifying through murals that you may be interested in connect with too. Thank you so much for reading. I am excited about the potential of the Lock Replacement Project for neighborhoods east of the canal.





ID	Comment Date	First Name	Last Name	Neighborhood	What improvements are most important to you?	Comment
V1 9	12/20/2023	Peter	Cook	Holy Cross	Quality-of-Life Improvements, Economic Opportunities	Please do not waste your time and taxpayers' money replacing the IHNC lock. I say this because it isn't worth the effort. The economic benefits promised more than a century ago by the original boosters of the Industrial Canal never materialized. It never became a major conduit of shipping traffic. It didn't spur the growth of major industries along its banks. Instead, the Industrial Canal has had an enormously detrimental impact in many respects. It further isolated the Lower Ninth Ward from the rest of New Orleans; it contributed to the destruction of the city's precious wetlands (see: Bayou Bienvenue); and, along with the equally ill-advised and economically-disappointing MR-GO, it funneled a massive storm surge right into the middle of the city that devastated the Lower Ninth Ward and killed hundreds of our fellow citizens. In a perfect world, the Industrial Canal would be filled-in to create a large public park stretching from the river to the lake. Yet now comes the US Army Corps of Engineers seeking to win over residents to its newest plan to replace the locks safely with minimal environmental damage. I am not worried that the floodwalls and levees that the Corps would build for this project will somehow fail. No, I oppose the lock replacement project because it is impossible to justify the project's \$1.2 billion price tag and the massive inconveniences it will create for those of us who live in the Lower Ninth Ward and St. Bernard Parish. The Industrial Canal just isn't a vital economic artery. I know that barges currently stack up and wait for 12 to 18 hours to pass through the current locks. However, those costs - both in time and money - were long ago factored into the business models of the companies along the canal that depend on those shipments. Otherwise, the INHC sees very little traffic. I know the Corps says the lack of traffic is due to the canal's outdated and inadequate locks, but that's just circular reasoning. There is no public outcry for the locks to be replaced. No one believes that new
9	12/20/2025	reter	COOK	HOLY CLOSS	opportunities	project and then quietly shelve this plan once again.





LOCK: THE LAST REMAINS OF MR-GO The US Army Corps of Engineers has revived a archaic S1.4 billion plan to demolish and replace the lock in New Orleans' Inner Har Navigation Canal (IHNC), known as the Industrial Canal. The Corps began pushing fo larger lock in the 1950s as part of the Mississippi River Gulf Outlet (MR-GO) project, when shipping interests envisioned the river harbor becoming a global maritime hu Replacing the lock to promote deep-water transit was authorized during this mid-20 century "seaway era", along with the construction of MR-GO and the Gulf Intracoas Waterway. MR-GO was an economic failure and environmental disaster from the st ultimately causing the catastrophic flooding of New Orleans and St. Bernard Parish during Hurricane Katrina. MR-GO funneled storm surge into the canal, where the le broke, inundating the Lower Ninth Ward with ten to 15 feet of water. The Corp's fla design, neglect of geologic considerations, persistent pattern of "cost savings" at th expense of safety, and overly optimistic engineering assessments were found to har to the levees' collapse and devastation of the neighborhod. The Corps has continu advocate for a larger, shallow-draft lock on behalf of the barge industry, though use the canal, and overall reliance on the inland waterways, have been in long-term dee Building funds have never been Congressionally appropriated and the project has b widely opposed by the community and environmental and social justice groups. De of independent analysis have contested its rationale and it has been halted three ti in US District Court. If this massive project moves ahead, it will bring more than a d of heavy construction into four residential neighborhoods, dismantle levees and floodwalls, excavate the canal and unearth toxic sediment from its floor, destroy th historic St. Claude bridge and replace it with one roughly six times higher, and allow intensely confined Mississippi River further into Bywater, St. Claude, Holy Cross, an Lower Ninth Ward. Recovery of the Lower Ninth	ID	Comment Date	First Name	Last Name	Neighborhood	What improvements are most important to you?	Comment
V2 jonat harris Noise at a pivotal time. A LEAKY PROPOSITION: WHO BENEFITS, WHO PAYS, AND WHO'S A Reduction, Reduction, RISK? A larger lock is being sold to state and local officials as necessary infrastructure v2 jonat harris Economic		12/21/2023				Noise Reduction, Economic	during Hurricane Katrina. MR-GO funneled storm surge into the canal, where the levees broke, inundating the Lower Ninth Ward with ten to 15 feet of water. The Corp's flawed design, neglect of geologic considerations, persistent pattern of "cost savings" at the expense of safety, and overly optimistic engineering assessments were found to have led to the levees' collapse and devastation of the neighborhood. The Corps has continued to advocate for a larger, shallow-draft lock on behalf of the barge industry, though use of the canal, and overall reliance on the inland waterways, have been in long-term decline. Building funds have never been Congressionally appropriated and the project has been widely opposed by the community and environmental and social justice groups. Decades of independent analysis have contested its rationale and it has been halted three times in US District Court. If this massive project moves ahead, it will bring more than a decade of heavy construction into four residential neighborhoods, dismantle levees and floodwalls, excavate the canal and unearth toxic sediment from its floor, destroy the historic St. Claude bridge and replace it with one roughly six times higher, and allow an intensely confined Mississippi River further into Bywater, St. Claude, Holy Cross, and the Lower Ninth Ward. Recovery of the Lower Ninth, where the canal caused the worst damage and rebuilding funds were most egregiously slow and scarce, is finally gaining momentum. The project would reverse years of hard-won progress, destabilizing the neighborhood again, severing it from the rest of the city, and discouraging reinvestment at a pivotal time. A LEAKY PROPOSITION: WHO BENEFITS, WHO PAYS, AND WHO'S AT RISK? A larger lock is being sold to state and local officials as necessary infrastructure for





ID	Comment Date	First Name	Last Name	Neighborhood	What improvements are most important to you?	Comment
						actual use of the lock and exaggerate the impact of delays due to capacity. More importantly, the Corps' justification doesn't account for: • The distribution of economic benefits, costs, and risks among stakeholders inside and outside of New Orleans including industry and public interests • Consideration of alternatives to lock replacement other than a baseline "do nothing" approach. Significant factors affecting future market dynamics in the freight industry and major cargo sectors. The growing impact of climate change on the navigability of waterways. • The project's short- and long-term harms to public health and safety, housing and neighborhood redevelopment, racial equity and justice, and the environmental and economic and environmental revitalization of New Orleans and southeast Louisiana. MIRED IN MR-GO OR CHARTING A NEW COURSE? The plan to expand the IHNC lock is an obsolete political relic. It's the last vestige of the misguided MR-GO era and the costliest civil engineering mistake in US history. This mistake has wasted millions of public dollars, increased the region's poverty and inequality, and ravaged our coast. Experts agree that 21st-century water management will hinge not on behemoth civil works but on ecosystem restoration and adaptation for a changing climate. That shift means reshaping our water-based industries and economies as well as our landscapes. The nation is looking to Louisiana as we pioneer this complex and challenging work: o Do we restore and protect our natural assets or sacrifice them to costly hydroengineering projects with unproven benefits and enormous public risks? o Do we boost profits for a few companies while wreaking havoc on vulnerable neighborhoods and choking off opportunities for residents? o Do we open another grisly chapter of the MR-GO story, or do we close the book on this backward boondoggle once and for all? THIS PROJECT MUST BE STOPPED. WE MUST ACT NOW. The Corps is currently repackaging the project, hoping to remove the current legal injunction and sec A dra





ID	Comment Date	First Name	Last Name	Neighborhood	What improvements are most important to you?	Comment
						that lifts many more boats than this relic of a reckless past. Jonathan Harrison, Resident and homeowner, Holy Cross Neighborhood





ID	Comment Date	First Name	Last Name	Neighborhood	What improvements are most important to you?	Comment
E1	12/18/2023	John	Andre		1. Silent	
			WS		railroad	
					crossings at	
					Poland Ave	
					2. Royal St.	
					Lessers St. and	
					Chartres	
					3. St in Bywater	





1. Blight removal in commerically zoned areas 2. Local businesses in commercially zoned areas 3. Ferry between Holy Cross and Bywater

> Since Katrina, St. Claude Ave has in a serious state of blight, even when people, like Sankofa? try to develop they get stopped by permit issues. Property owners along St. Claude leave old buildings to rot and don't take care of upkeep or development laws should be enforced to stop the blight. Also, along St. Maurice Ave, there are buildings such as a corner store, a deconsecrated church, and the old Martin Luther King School that are being hoarded by Blake? Jones - in a state of lifelessness, myself and others have tried to rent the old corner store, which he claims he will "build to suit" but then he asks for a year's rent in advance before he will put electric wiring, walls and plumbing. The last I heard, someone was taking it then he decided that construction materials had become too expensive. This has been going on for over a decade. Meanwhile, our neighborhood - one of the most traditional in New Orleans continues to lack life! No cafes, restaurants, food. The St. Maurice corridor could breathe life into Holy Cross. It is away from the construction, too. To further breathe life into Holy Cross, I suggest a ferry boat between Bywater or Marigny and Holy Cross. This could make it a destination and ease traffic issues during consutrction, instrad of focusing on the aspects of the lock that are detrimental to our neighborhood, these suggestions would put a focus on the future of Holy Cross.



E2

Tamal

vn

Harris

12/13/2023







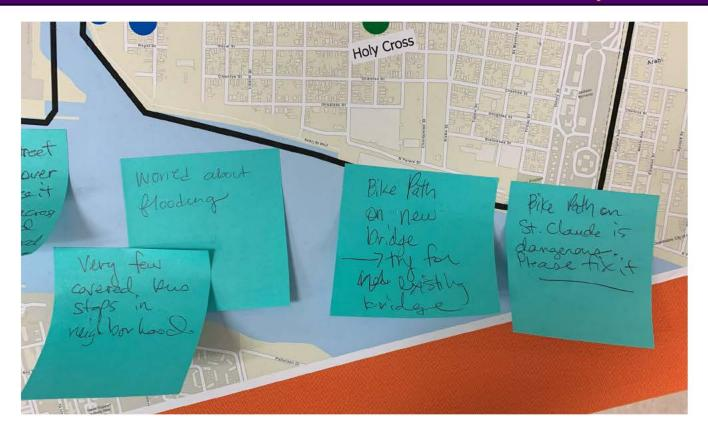
December 11, 2023

Transportation









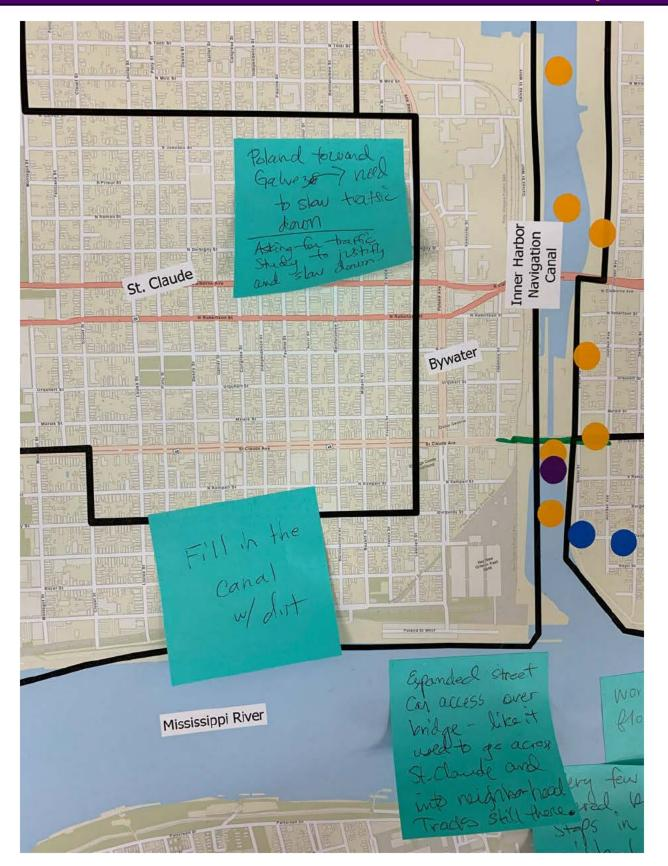




1 at m_ce i claud 1061 wants traffic and barge traffic study along · 2018- mtg @st. Mary -7 requested a traffic study Rev. W. Calkoun JR. 79364 Sychoo rafic vehi abranon ecox. M JrlyKinsegmail. PTA bus line on St. Chartres near Backanal - no bus to st. clande for lick lyking-where can sene feedback ?? lows d Jack email



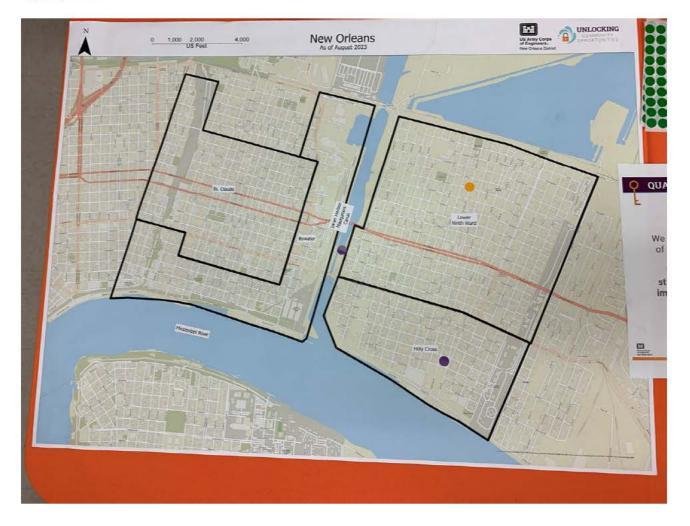








Quality of Life







Postifi SPERSIDAY EASELDAD DEEX, A FEMALES MORES IN AFFORMANTE DEFINITION OF A FEMALES MORES IN AFFORMANTE 30 30 52 50 FT/PP (0,48 m⁻¹) 3M THIS IS SILLY. MITHOUT MITIGATING THE REAT INCREATS ON PROPERTY VALUE, PROTECTING ASSETS OF PROPERTY NAMES THIS IS MERE WINDOW DRESSING. Solar Field to subsidize power Buy outs Hire local contractors Fiber to community ap-credit Union KING





have - Community gardens - New park wysplash pad - plantings we have - Climate chandy We already have or are working or all of these things. Close the the bridge & never open again (11 the reighborhood I seed moved for alvery hor comming gordens. 4- does not have commercial establishments so - Vestaurants we can have needs realthcare met within the Fafes neighborhood. -grocury stores " third spaces within walking distance.





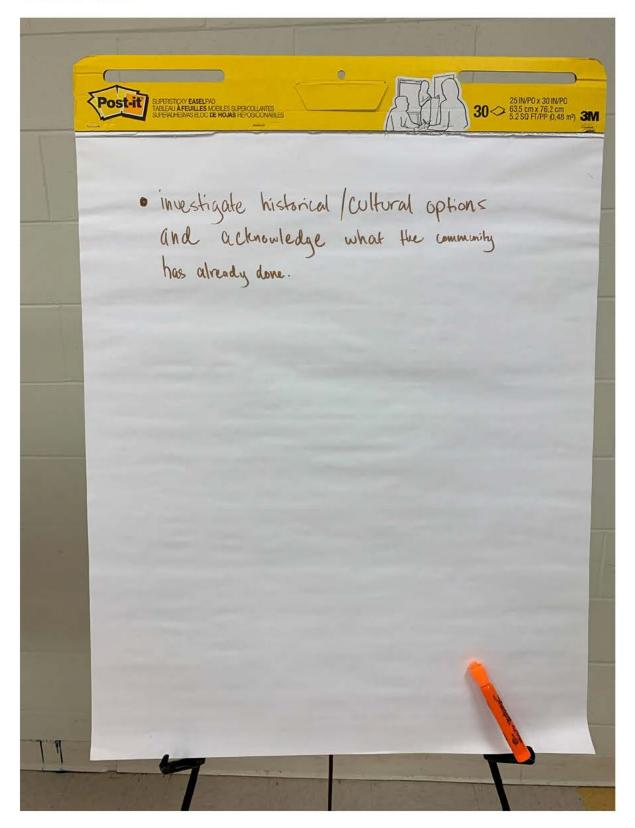
Economic Opportunity

25 IN/PO x 30 IN/PO 30 315 cm x 76.2 cm 5.2 SQ FT/PI2 (0,48 m³) 3W Post-it · Consider spaces that will be demotished to make north for successformation new construction · Housing: how one we judging success? one we returning to niginal 70 of Black home ownership? Howant Lg econ der. connet An in the base of the set and and Leocal high schools: training program MLK GWC 1 icholls · Subcontractors; quality ricing ding · Splash pad already in the works





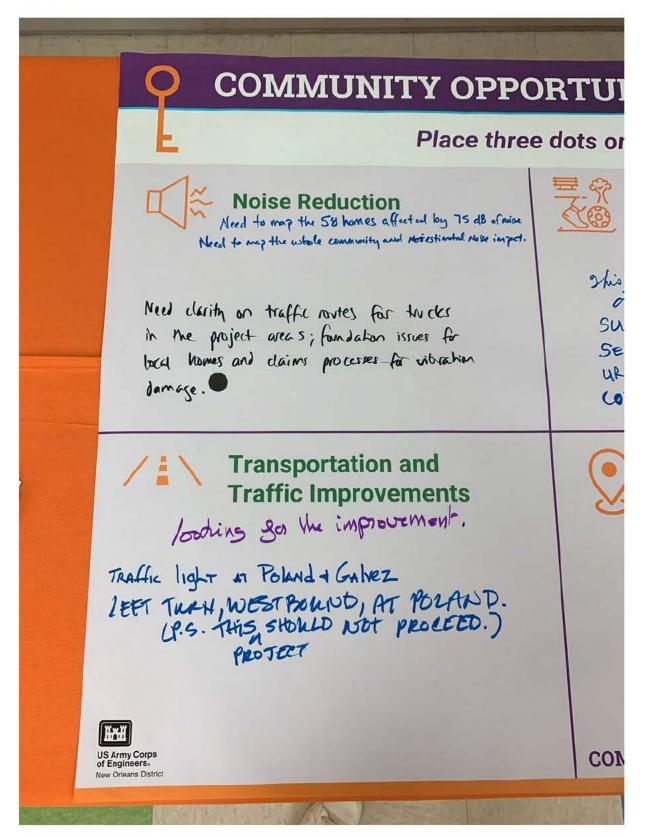
Cultural Resources







Priorities

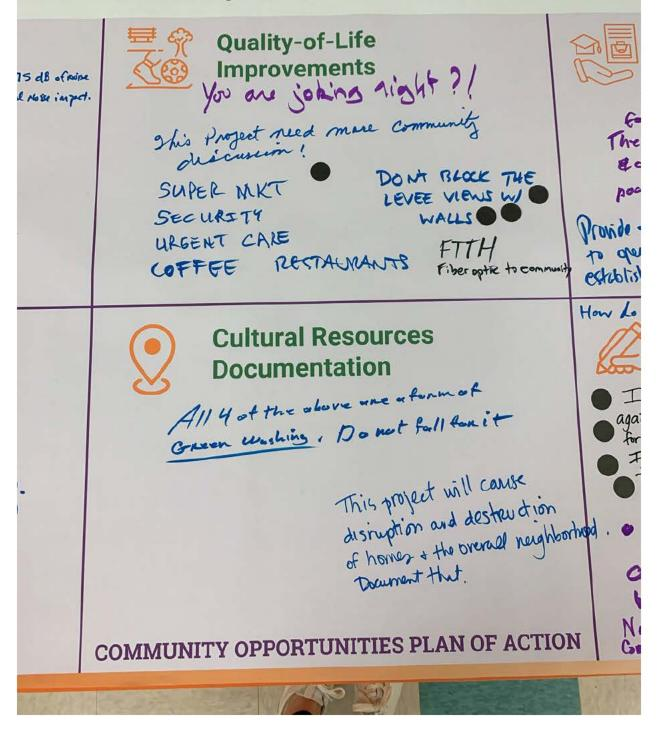






OPPORTUNITY PRIORITIZATION

ce three dots on your top community improvement







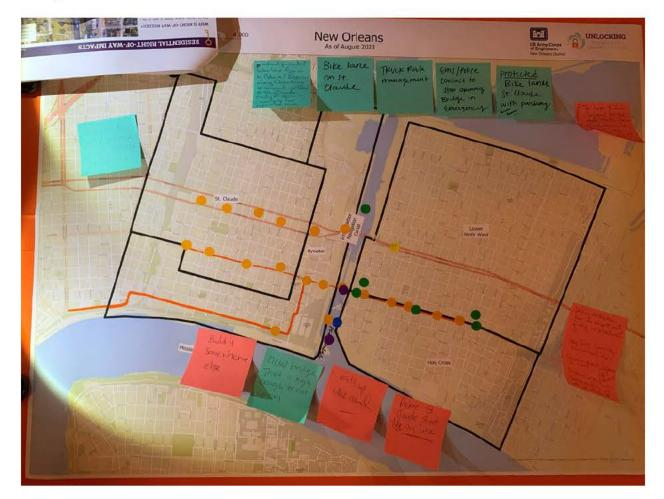
improvement ideas The pulse reanomic appentinities and For Ballinger & the other shipping concerns. The ACE plan will devistate local culture Ecomonuites, Uben Capitaliscon explotos poor people & people of colon. Shut it down T4E · BUY OUT EVERY HOME IN 4 AFFELTED Provide subsidies (signats NOIGHBORHOODS. to open new commercial establishments during construction. DCommunit How to you include dissent in outward-facing messaging, I live and work in the Lower 9th Ward and I am against the entire project! !! It will lower the quality of life For the Upper and Lower 9th Word Arabi/Chalmette/N.D. East. It will cause pollution/environmental damage/ greatly increased traffic. It is a terrible idea, and will only make the rich much richer! Sara Jacobell; The whole project is a dangerood and is and idea which once again demonstrates the ·1m ighborhood Complete lack of care of the army comp gos If this project helps the reithing this commontaly. **Whytocking** Need to documentall the negative COMMUNITY Commonte provided by this pro cess ! **'ION OPPORTUNITIES**





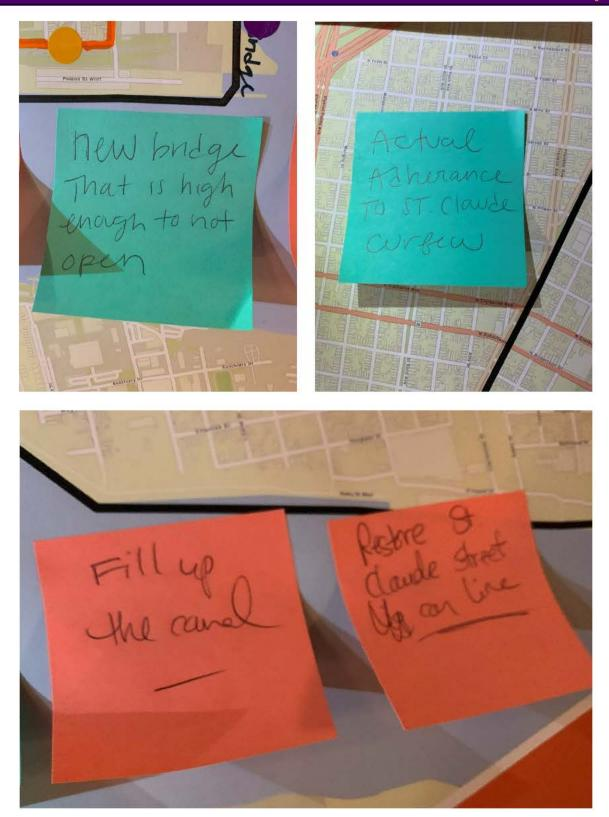
December 12, 2023

Transportation









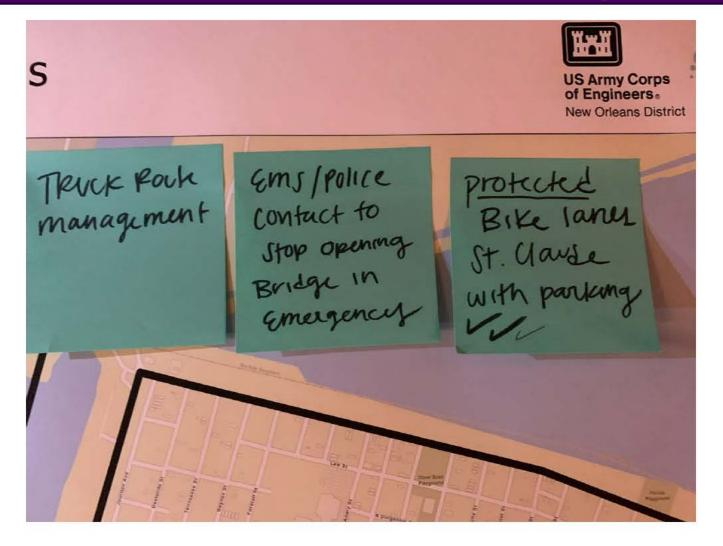




Easy St During construction-how do I get out & my neighborhood Cross- Leave the Holy Conorns about norane NUTFOU Preserve Levee Authoring whity will e all of Royal St Pauline St Whrt Poland Build it Somewhere else Sis Patien Ave











4,000 New Orleans As of August 2023 ext evil protected Bike lane 10 annes TRUCK on st. Clause manag





Quality of Life



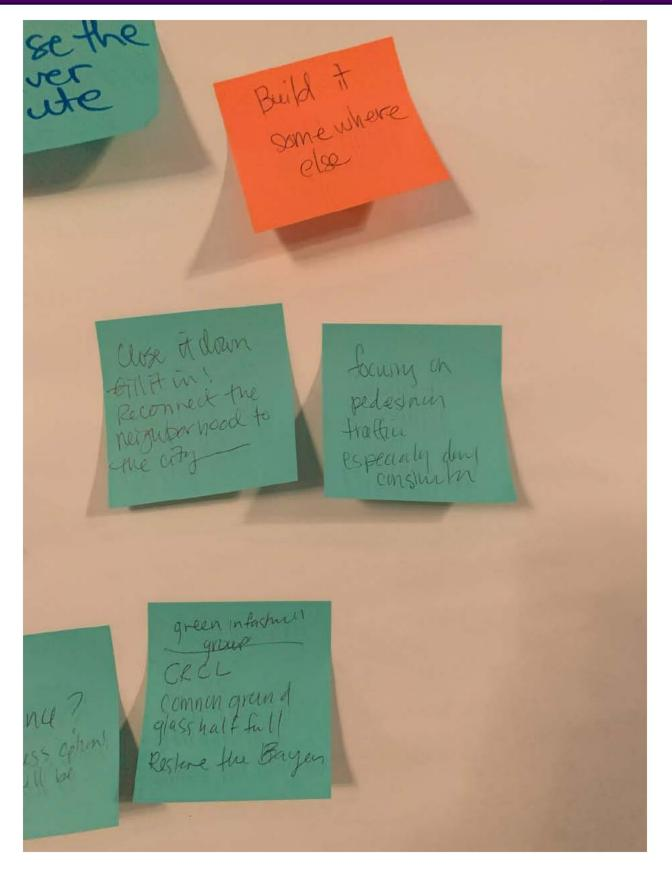




The US Congrans U.S.Atema Corps of Enconnect (Corps) to Corpstete TUB project the Statement in your public abruments is misteriling to the Public ordelited Close of fill Ft in Reconne neighbor the car fill the the canal green 1 Use current conal Flome grau Insurance ? Less + less ophini a who will be A bridge but invest in the commuticy green spaces parks fadd healthrose optice common of glass half Restance fl liable

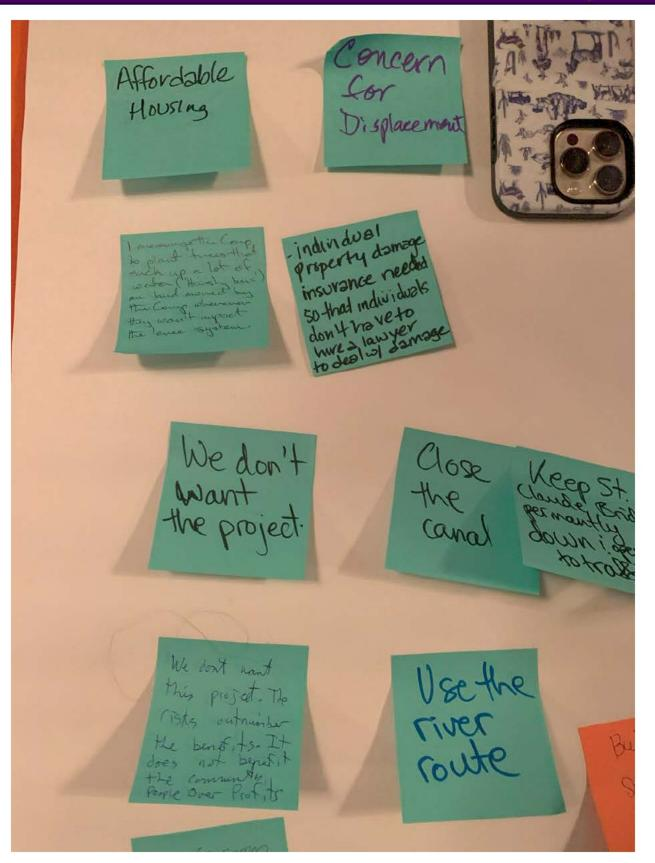






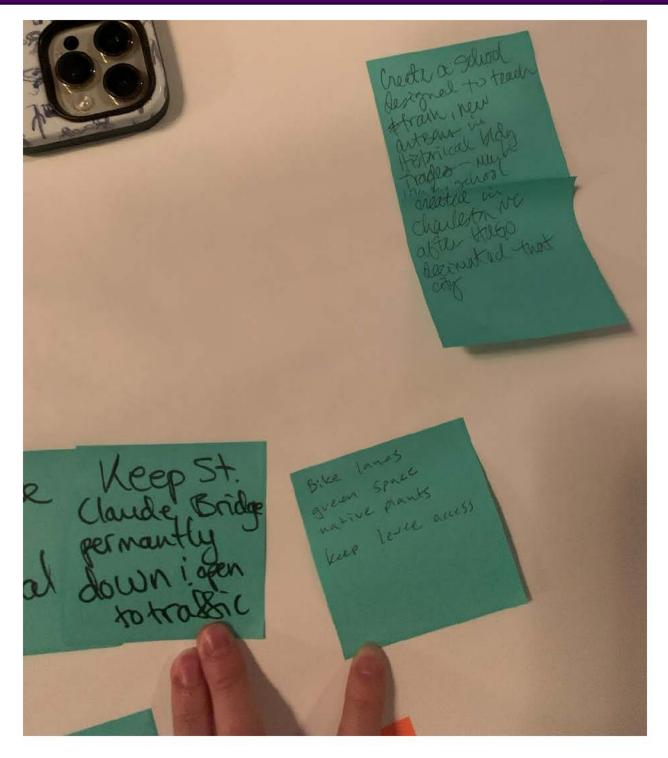
















Economic Opportunity

0 30 20 IM/PG x 00 IM/PO 65.5 cm x 76.2 cm 5.2 CG FT/PP (0.44 mPt **3M** Post-it Jouth Services & Job 12/12 Skills Training OSP (Yborsel) Job Placoment K Programing CREATER Finedres Blog School @ the South Mania What Bld, - nodeled after fur School in Charleston, N2, after Haso to half tran creftman to rebell & repair that higher was High rit why





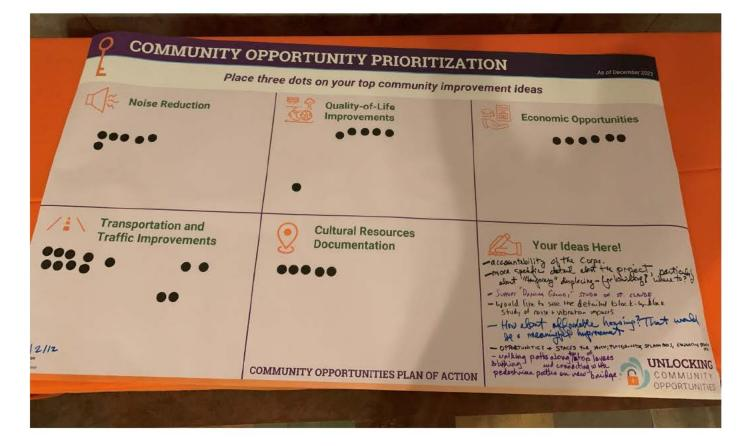
Cultural Resources

30 - 5:2 S0 FT/PP (0,48 m²) 3W PORTOXY FASELPAD RELEAL & FEMILLES MORLES SUPERCOLLAITES FERNERISMORES DE HOJAS REPOSICIONARIES Post-it St. Claude Bridge M The Florida We Bridge (Preservation) 12/12





Priorities







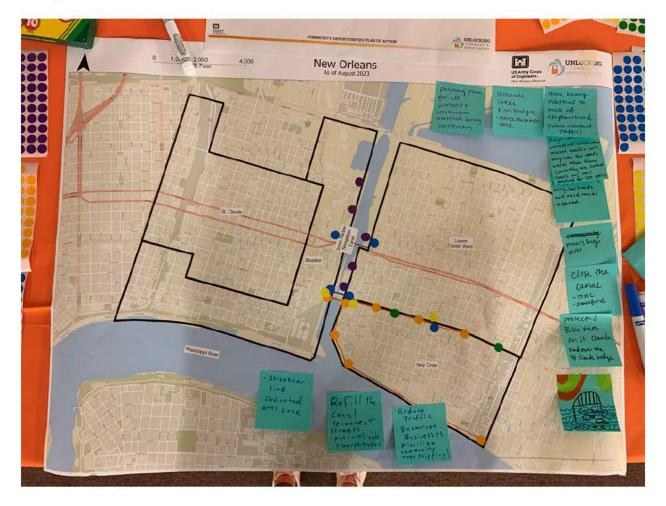
Your Ideas Here! -accountability of the Corps. resticular he pro about more specific det my" displacing - Gr bould - SUPPORT "DANCING GROUDS" STUDIO ON ST. CLAUDE - Would like to see the detailed block-sy-block t wal Study of noise & vibration impacts but affordable housin - OPBRTUNITIES + SPACES FOR HUTH; PLAYGROUNDS, SPLAM ADS, EDULATUN SPANT CKING patts along the top levees walking connecting with COMMUNITY 2 bothing and pedestrian pettes on new bridge OPPORTUNITIES)N





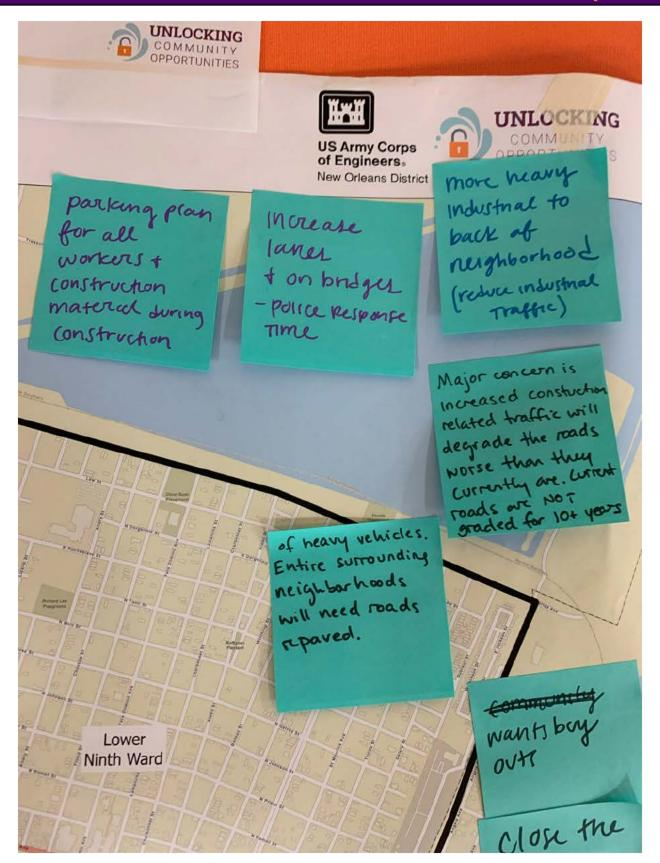
December 13, 2023

Transportation



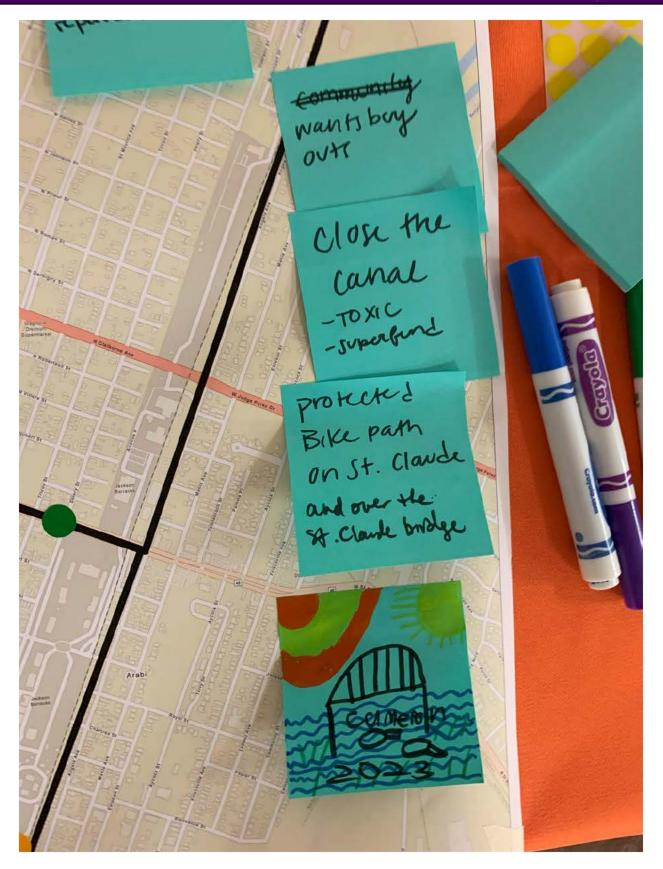






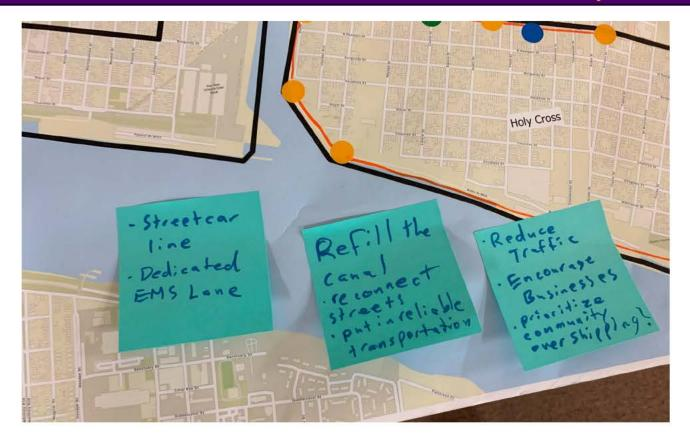














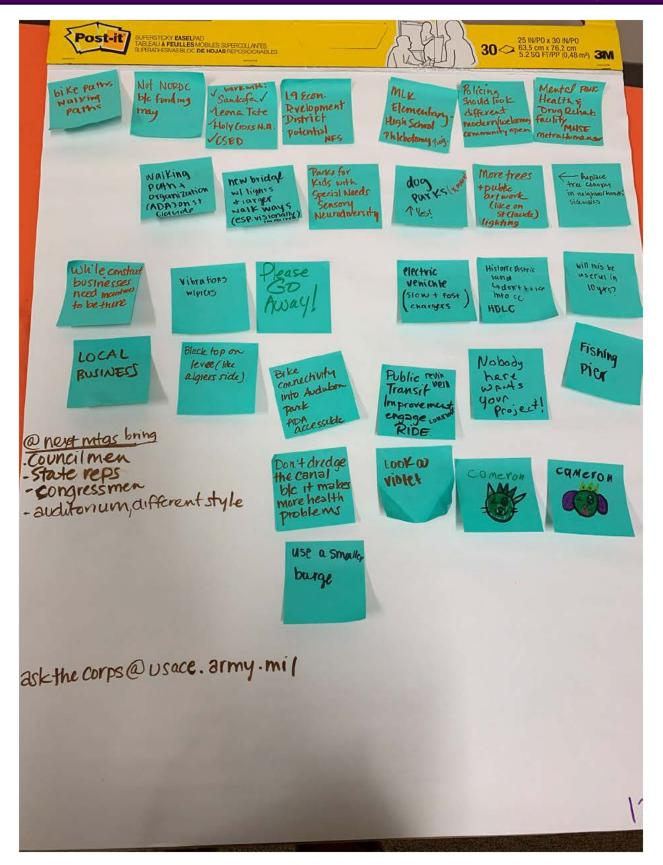


Quality of Life













Economic Opportunity

IDEAS? Thoughts? Electric Vehicle Charging Stations (Economic Development | Business Development) Bonding Capacity Assistance for Small Businessis from this community Financial Assistance Support Re. invoicing + turn around for Phyments Job Skills Training to prepare work force that will be redded · specifically trades // partner with schools in area [ulk yps; curr] Recreation > Possibility for kayaks, etc. Additional assistance to support homeownership as well as maintain ownership of home. Provide support and resources for family/residents who cannot afford to repair home.





Toughts? Stations navg Busi Post-it SUPERSTICKY EASELPAD TABLEAD A FEMILLES MOBILES SUPERCOLLANTES SUPERADHESING BLOC DE HOJAS REPOSICONABLES 30 25 IN/P0 x 30 IN/P0 63 5 cm x 76,2 cm 5.2 S0 FT/PP (0.48 m²) 3M for (Opportunities for local residents to get Re. inuz the work; money flowing back into the pare wo er with Neighborhood r kayak tosup Oneners Small Business Development to start a business resour to repres



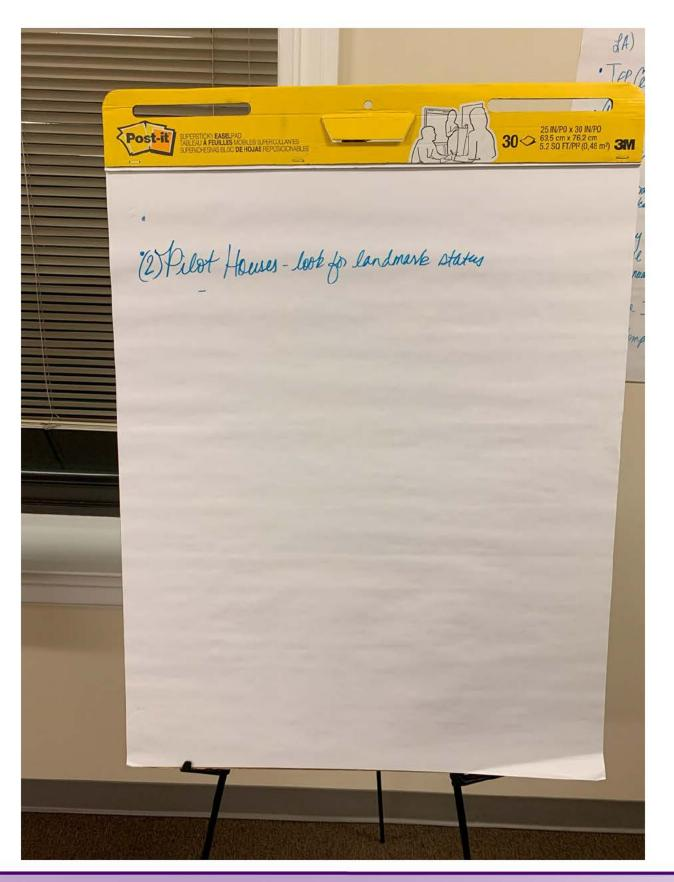


Cultural Resources

Battleground · Battleground Baptist Church Concertheddest in US, oldestin LA) · TEP Center on St. Claude (Old McDorogh 19) Rosench for resident timbrase · a Nice N/elcome Sign, (St. Claude) · Bush Park (Hats Domino der.) • HDLC-update quidelines on sustainability ! - auch frims - permeable driveways not allowed · Oral History (faith-bad) - Rev. Acgle - Women nud to be highlighted as well · Close the Industrial Cornal St. Maurice Complex -12/13



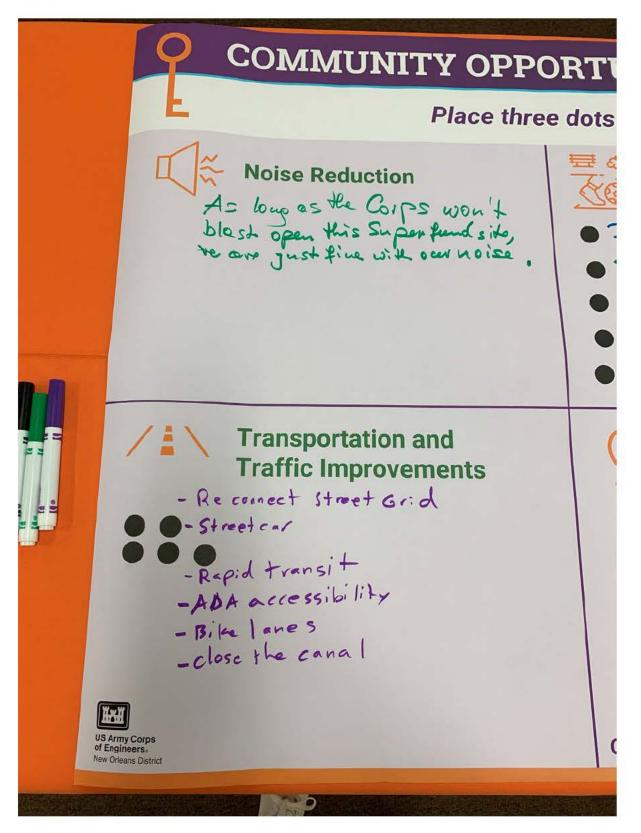








Priorities

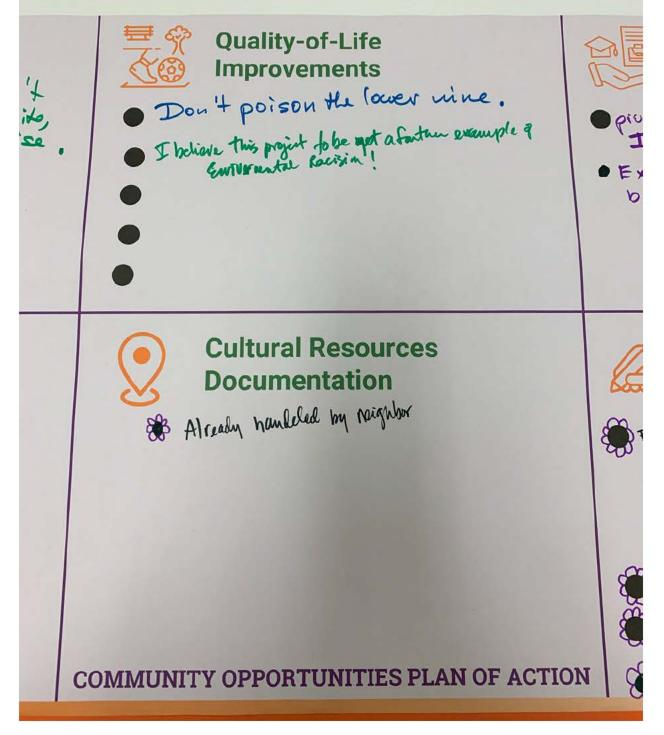






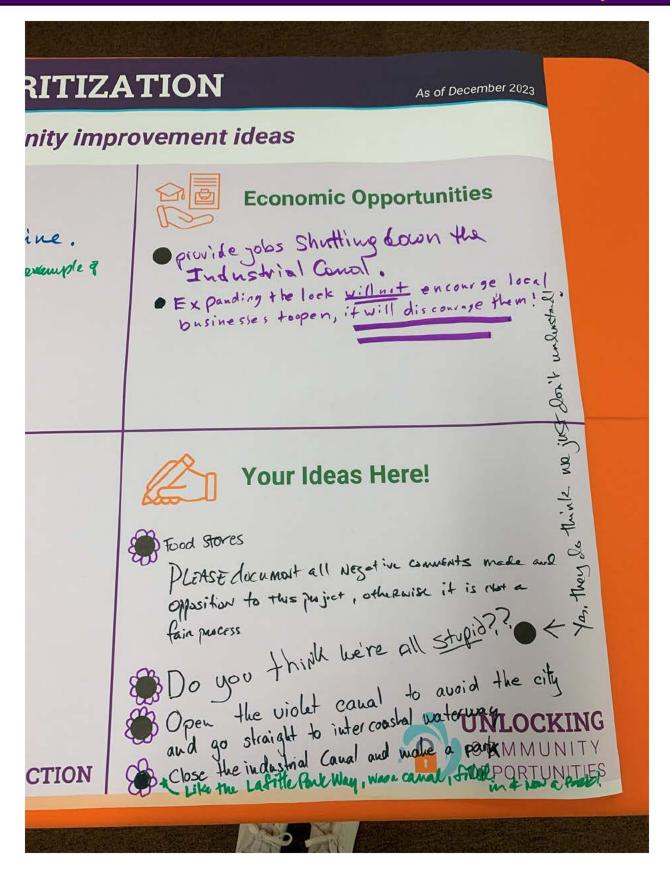
OPPORTUNITY PRIORITIZATION

ce three dots on your top community improvemen







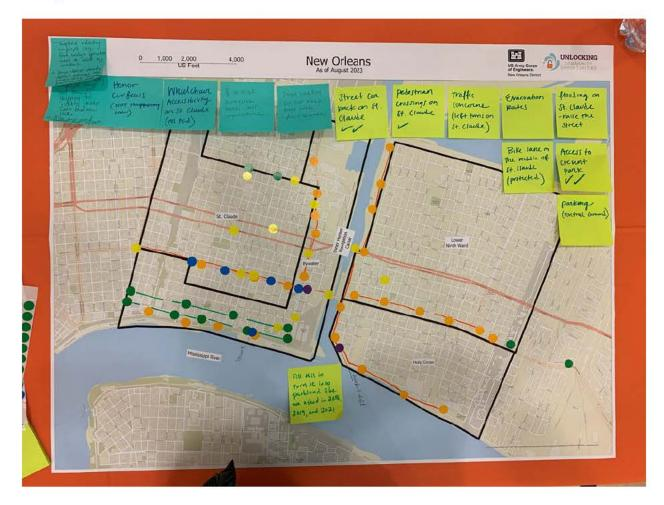






December 14, 2023

Transportation



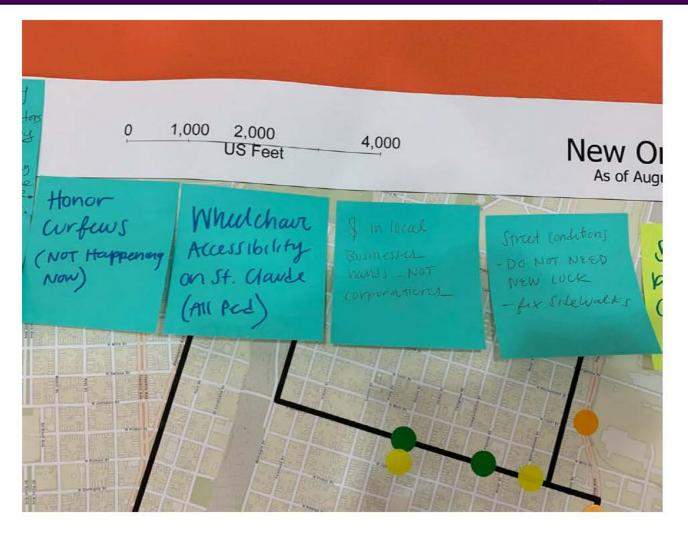




shipping industr employee Sau 1 apenators 12 VOV VO abid 10 V curfens. E dureau er Says USA(nage & 0 nan DU make 0 Q 101 ch Ave AVO Music Aris

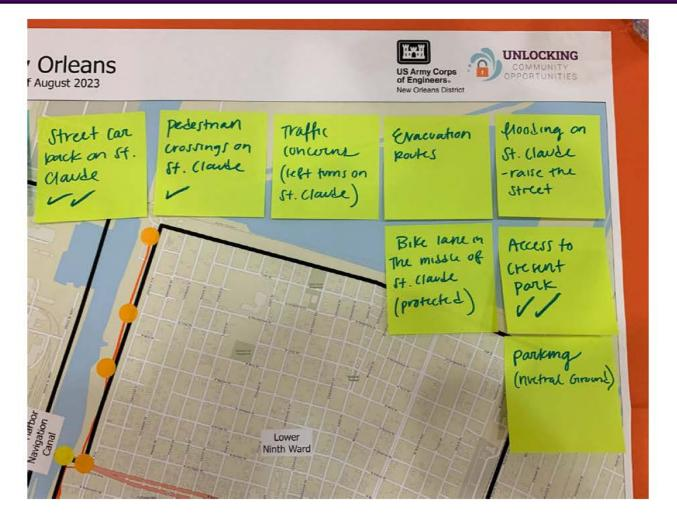








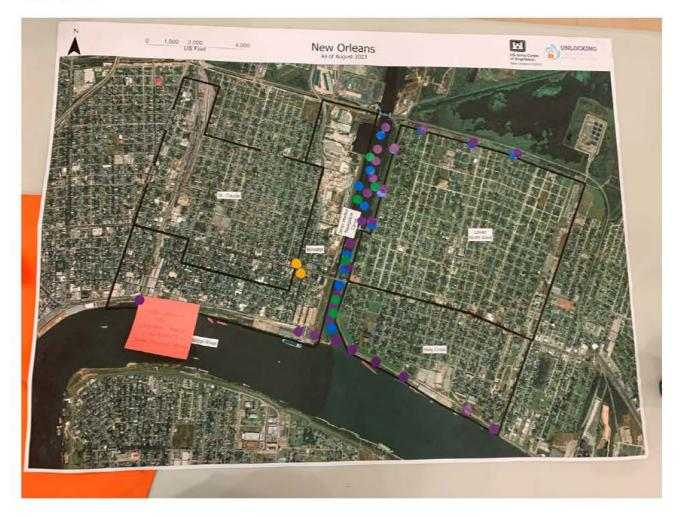








Quality of Life







30 - 25 M/PO > 30 M/PO 65.5 cm x 76.2 cm 5.2 SQ FT/PP (0.48 m) 3M Post-it ELSENGTICKY EASELMAL ower? - Food acon 7 Grocery Stores > not enough community gardens More ac cers to Present Park esp. on bike + wheel chairs Direct in come to constitutions Getdirectly Creation of a flordable throang in 19 m the am mentiles have maked in 14 m -engazing plater gone have now is inportant Paranership ppul Commun Ned mon resources to then tidoprogramming lite swimming, sanchez is party good but maenines 2/14





Garchenon Marais - Jeres a Reiger will be impacted by bridge, avoid impact + Potential partner for garden (buy empty lot corner Japonica & Marais) The best thing for our quality of life would be for this project to be stopped. •= fill it all in with (NON-leaded) = fill the thing in and close it up for good !! 2/14





Lowerghward - Police Presence throughout -used to have station peters Pagramming = -some unue along st. claude fory outh phusic lessons, outdowsman DOMANTINITY. outdoorspace heed an enclosed area from being autside > Daseball games > playpounds need upkep COMMATT Holand Ave - Green in frashucture Sesp flooding at Claiborne + Poland AthWard & St. Berneurd vely an eachothen Heatthane more man ursunt care in gen Histon / museum We old lock house Green infrastructure to connect people asmuseum





Economic Opportunity

30 - 5.2 S0 FT/PP (0,48 m²) 3M PERSTICKY EASELPAD BLEAU À FEUILLES MOBILES SUPERCOLLAITES PERADHESINAS BLOC DE HOJAS REPOSICIONABLES Post-it · Allocate functing toward education - what are other avenues of success - (concerns about homes; were ming four hations, stress) · Assistance for Small Biz - Inining oppositunties - More funding · Recess to good quality food - Red grocery offisns that one closes - Red grocery offisns that one closes - local, affordable, fush produce - local, affordable, fush produce - rothing spoiled, leftora topice from Consider age demographies in neighborhoods - Where is jobs shills training relevant (ay wire) - Where is relogation, permanent?





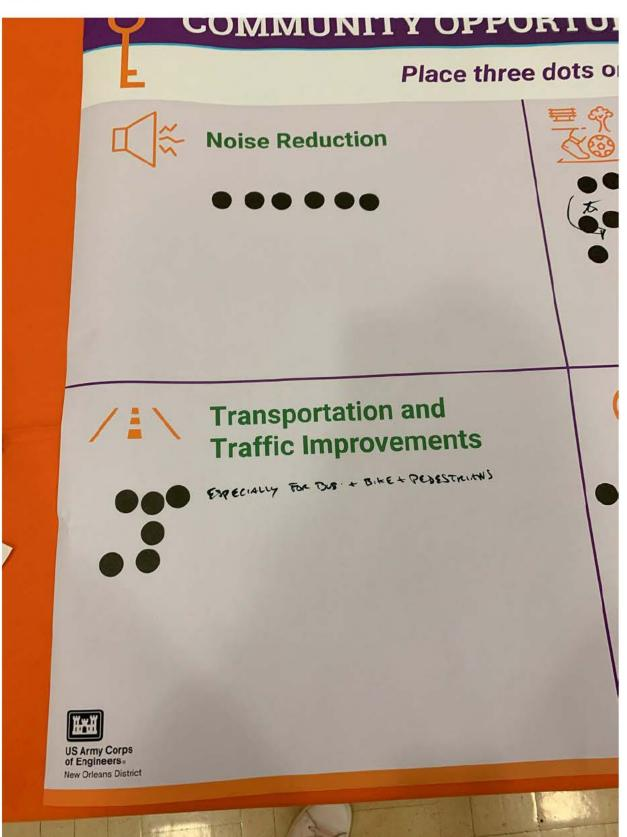
Cultural Resources

Post-it PERSTICKY EASELPAN BLEAU & FEUILLES M 30 - 25 NPO x 30 NPO 63.5 cm x 76.2 cm 5.2 SQ FT/PP (0.48 m) 3M Recognition of homes built over 100 yrs ago in neighborhoods · History on WWII, Koran, Viltnen War Veterans Inag, afgenishin in military during desegregation! THEFT · Race Riot Black men working in factory Desire and of Cound (near Higgins)





Priorities

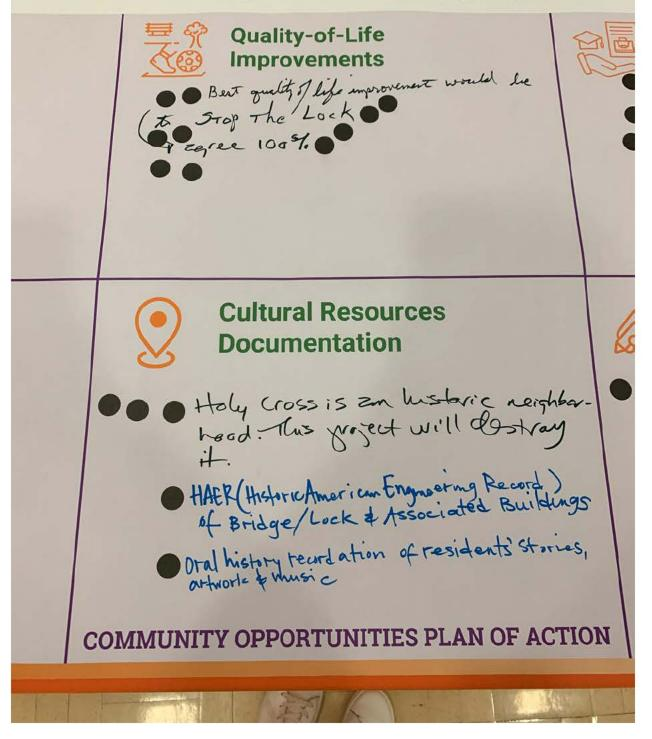






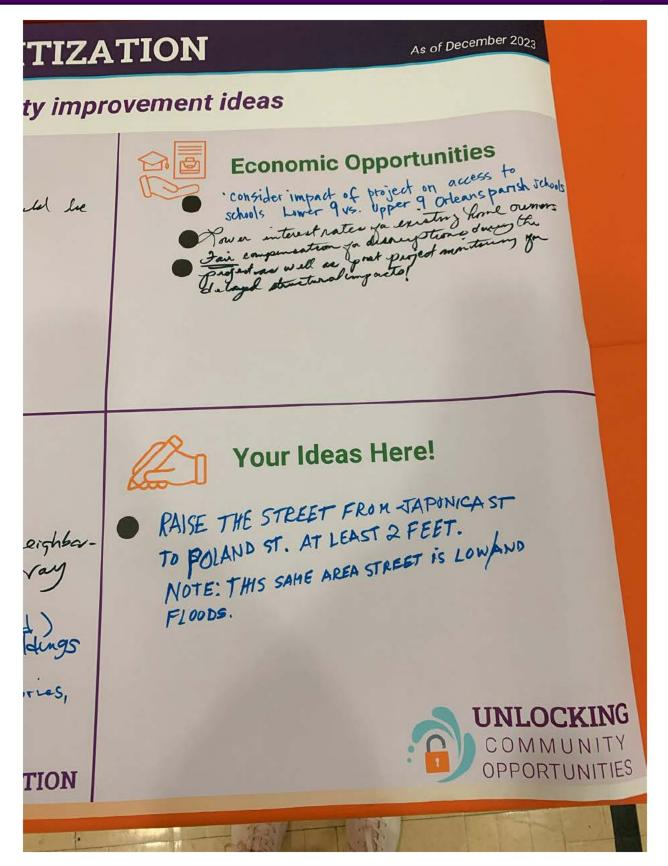
Y OPPORTUNITY PRIORITIZATION

Place three dots on your top community improvement













Post-it 30 - 25 BUPO x 30 8490 53.5 cm x 78.2 cm 5.2 50 1799 0,48 m/ 3M Questions / Comments CAN you PLS PLOBLESH THE BARGE STUDY JALI HAVE BOON REFERENCE TO? THIS is A FREEDOM OF INFORMATION ART REQUEST. Why are y'all like this? We've been saying no for decades. Did you think lever failure and Salt water intrusion were going to change our minds? Lorisance pp). HOW DOES COMMUNITY IMPACT FIGURE IN TO THE COMPS' SE ENALIATION OF THE LOCK PROJE



